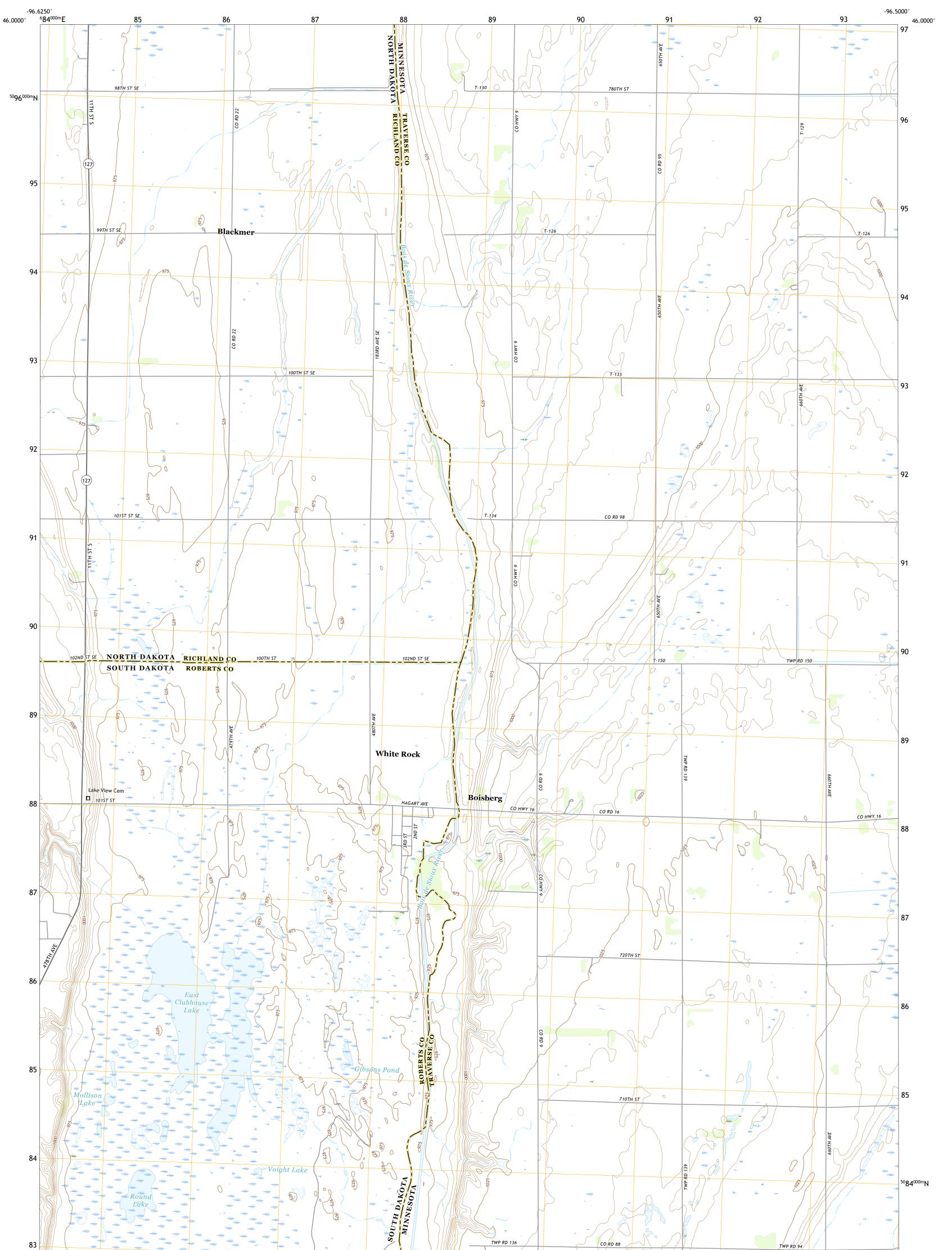
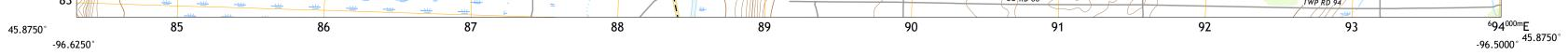




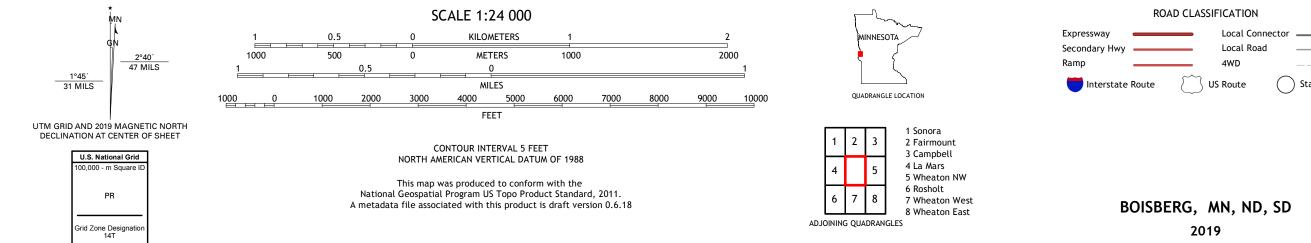
BOISBERG QUADRANGLE MINNESOTA - NORTH DAKOTA - SOUTH DAKOTA 7.5-MINUTE SERIES





Produced by the United States Geological Survey North American Datum of 1983 (NAD83) World Geodetic System of 1984 (WGS84). Projection and 1 000-meter grid:Universal Transverse Mercator, Zone 14T This map is not a legal document. Boundaries may be generalized for this map scale. Private lands within government reservations may not be shown. Obtain permission before entering private lands.

Imagery......NAIP, July 2016 - November 2017Roads......NAIP, July 2016 - November 2017Roads......OKIS, 1980 - 2019Names......GNIS, 1980 - 2019Hydrography.....Sayanya....National Hydrography Dataset, 2003 - 2018Contours.....National Hydrography Dataset, 2001Boundaries.....Multiple sources; see metadata file 2017 - 2018Public Land Survey System......BLM, 2016 - 2017Wetlands......FWS National Wetlands Inventory 1982 - 1984





State Route