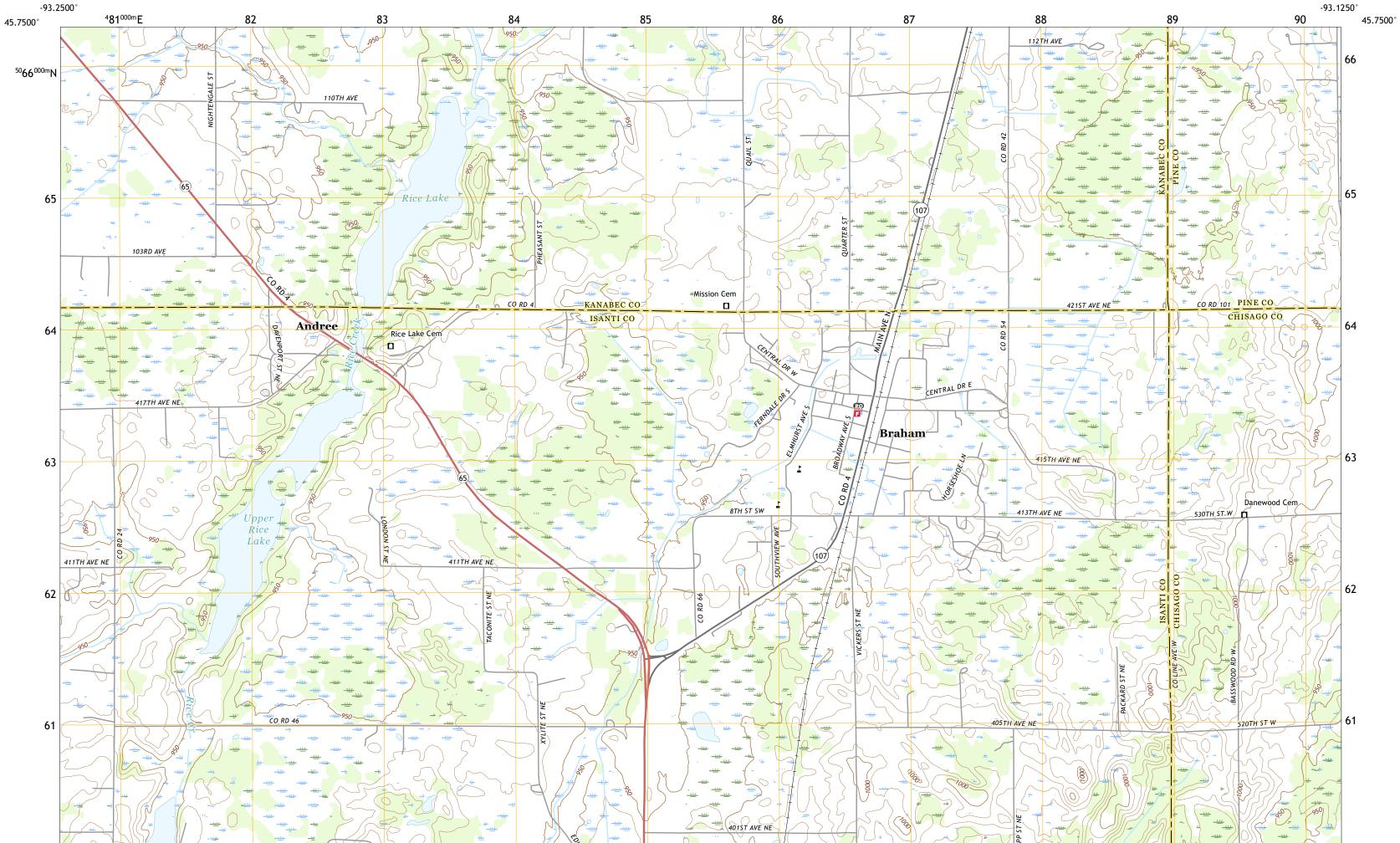
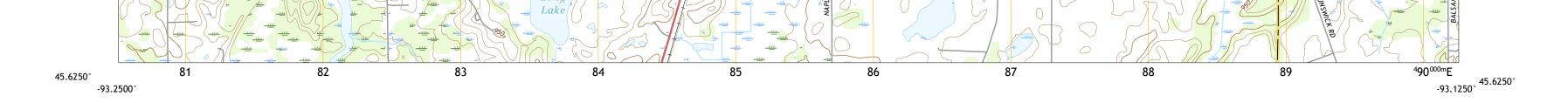




BRAHAM QUADRANGLE MINNESOTA 7.5-MINUTE SERIES

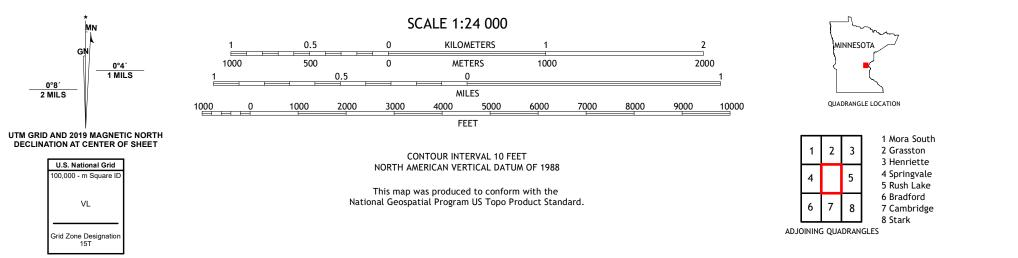


	Enison +			JE JANH	
		× × × × ×	~~~~~~~~~~~~~~~~~~~~~~~~~~~~~~~~~~~~~~		
			1 5 =		
	() () () () () () () () () () () () () (
/397TH AVE NE			() () () () () () () () () () () () () (TH AVE NE	=510TH ST-W
			- 10 Maria -	K= Contact of the second	
			36		59
The south of the second			36 3957H AVE		
				<u> <u> <u> </u> <u> </u></u></u>	
				Section Lake	
		7 1 1 1 1 1 1 1 1 1 1			
			**************************************	Linder	
					55
		Stanchfield Bàptist;Cem			
	* * *				
			Trollin La		
	**************************************	MAP			s
		Stanchfield	385TH		495TH ST.W 57
			950		
	950				
	Elm Park Cem		# 381ST-AVE NE		
					56
		45 ⁰			
	950	379TH AVE NE	₩ ₩ ₩		
		h status.			
	950			- 377TH AVE NE (950	2000 485TH ST W
		375TH AVE NE			
					5!
950 			950 373RD AVE NE		
			950 373RD AVE NE		
9			950 373RD AVE NE		
	The second secon		950 373RD AVE NE		
			950 373RD AVE NE H H H H H H H H H H H H H H H H H H H		54 54 54 54 54 54
		AGOTH AVE NE	373RD AVE NE 373RD AVE NE 3000 30		
HOGO HOGO HOGO HOGO HOGO HOGO HOGO HOGO		369TH AVE NE	373RD AVE NE		
		369TH AVE NE	373RD AVE NE		
HOGO HOGO HOGO HOGO HOGO HOGO HOGO HOGO		369TH AVE NE	373RD AVE NE		
HOGO HOGO HOGO HOGO HOGO HOGO HOGO HOGO		369TH AVE NE	373RD AVE NE		



Produced by the United States Geological Survey North American Datum of 1983 (NAD83) World Geodetic System of 1984 (WGS84). Projection and 1 000-meter grid:Universal Transverse Mercator, Zone 15T This map is not a legal document. Boundaries may be generalized for this map scale. Private lands within government reservations may not be shown. Obtain permission before entering private lands.

Imagery......NAIP, September 2017 - November 2017Roads.....U.S.CensusBureau,2016Names.....GNIS, 1980 - 2021Hydrography.....NationalHydrography Dataset,2002 - 2018Contours.....NationalElevationDataset,2016Boundaries.....Multiplesources;seemetadatafile2019 - 2021PublicLandSurveySystem......BLM,2020Wetlands......FWSNationalWetlandsInventory1982 - 2010





BRAHAM, MN 2022