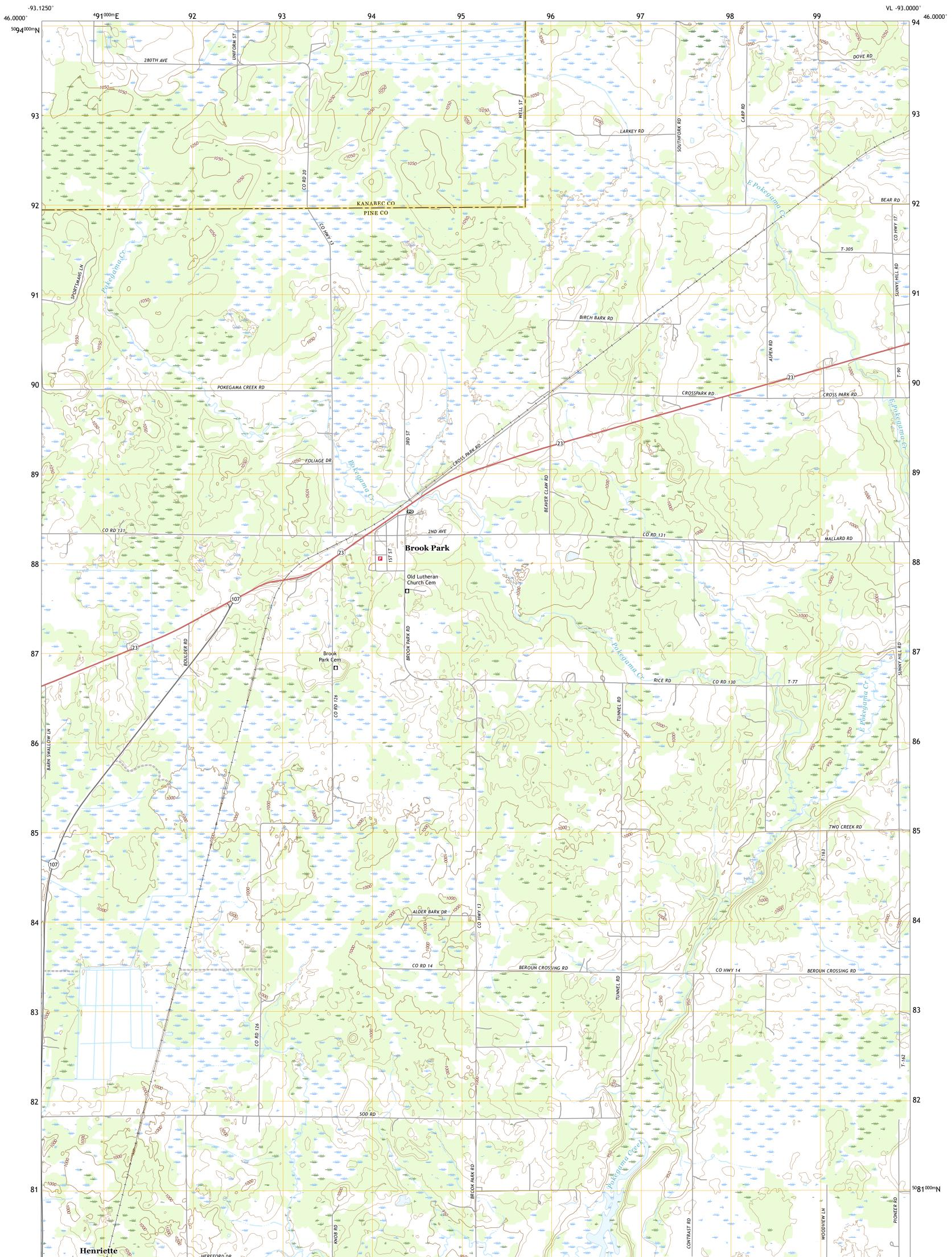


U.S. DEPARTMENT OF THE INTERIOR U.S. GEOLOGICAL SURVEY




BROOK PARK QUADRANGLE MINNESOTA 7.5-MINUTE SERIES





Produced by the United States Geological Survey North American Datum of 1983 (NAD83) World Geodetic System of 1984 (WGS84). Projection and 1 000-meter grid:Universal Transverse Mercator, Zone 15T This map is not a legal document. Boundaries may be generalized for this map scale. Private lands within government reservations may not be shown. Obtain permission before entering private lands.



MN (

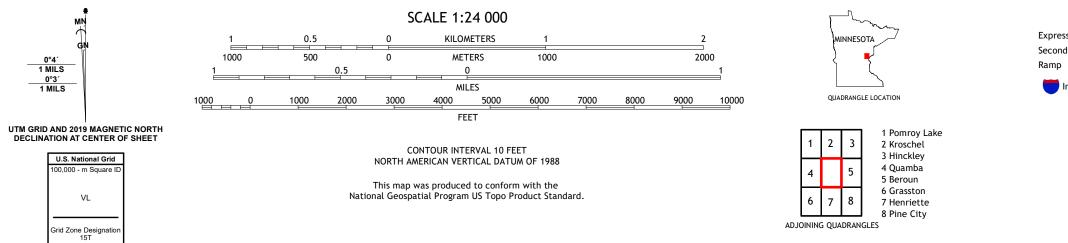
U.S. National Grid 100,000 - m Square ID


VL

Grid Zone Designation 15T

0°4′ 1 MILS

0°3′ 1 MILS





BROOK PARK, MN

2022

