
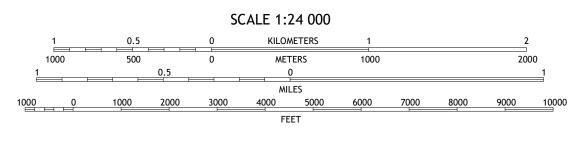


Produced by the United States Geological Survey

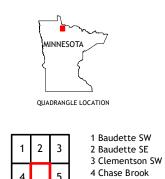


Grid Zone Designation



CONTOUR INTERVAL 5 FEET
NORTH AMERICAN VERTICAL DATUM OF 1988

This map was produced to conform with the National Geospatial Program US Topo Product Standard.



ADJOINING QUADRANGLES

5 The Pines

6 Chase Brook SW 7 Ludlow Lookout Tower 8 Wayland SW

