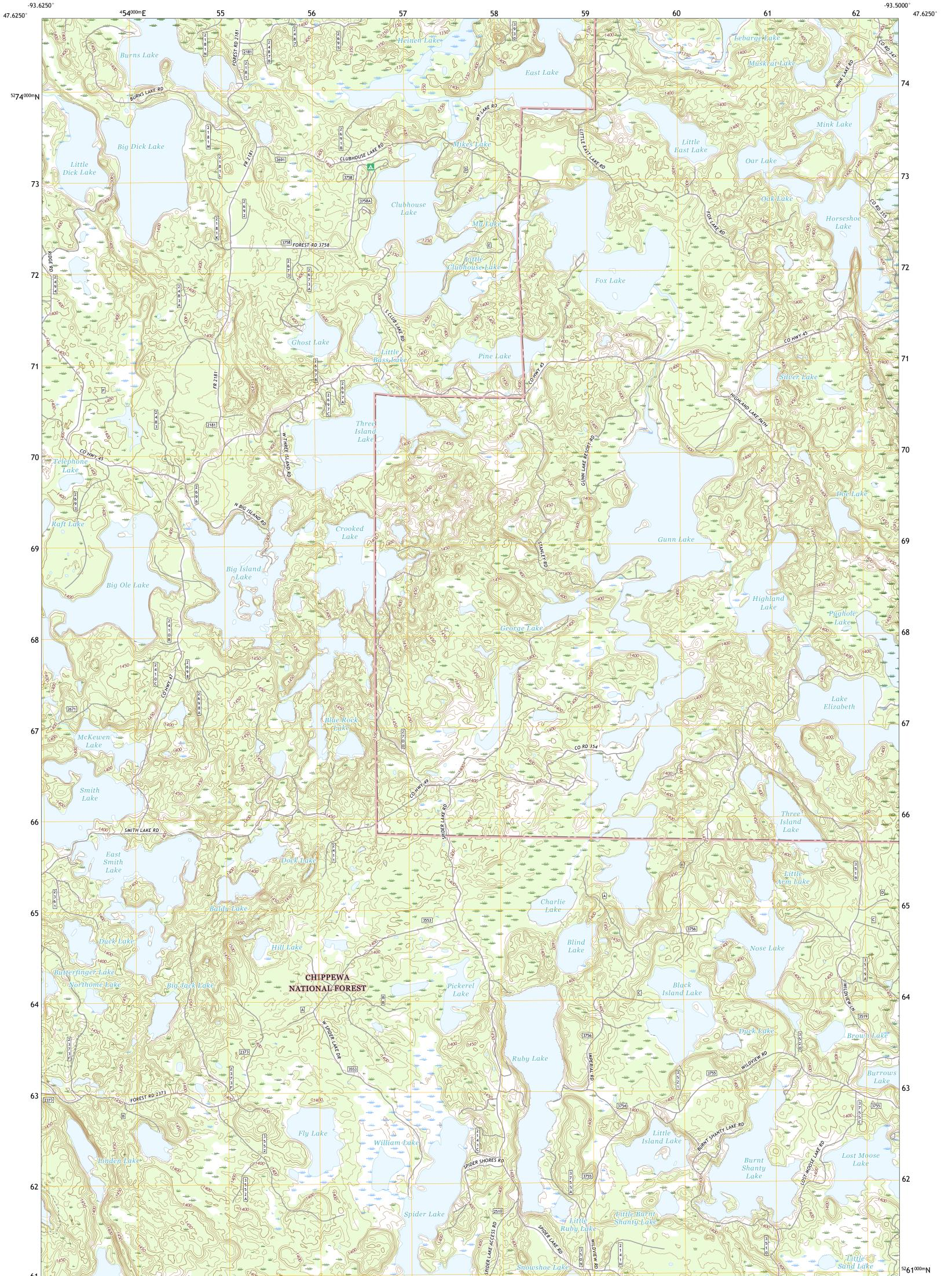


The National Map US Topo

UIS

CLUBHOUSE LAKE QUADRANGLE MINNESOTA - ITASCA COUNTY 7.5-MINUTE SERIES




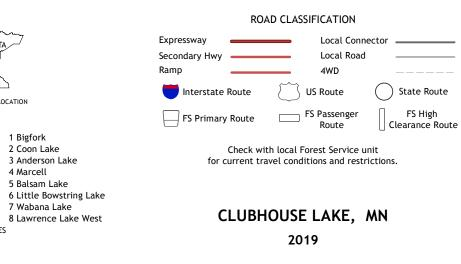


Produced by the United States Geological Survey North American Datum of 1983 (NAD83) World Geodetic System of 1984 (WGS84). Projection and 1 000-meter grid:Universal Transverse Mercator, Zone 15T This map is not a legal document. Boundaries may be generalized for this map scale. Private lands within government reservations may not be shown. Obtain permission before entering private lands.

.....NAIP, July 2017 - November 2017 Imagery.... Roads..... Names......GNIS, Not Available Hydrography......GNIS, Not Available Contours......National Hydrography Dataset, 2002 - 2018 Contours.....National Elevation Dataset, 2016 Boundaries.....Multiple sources; see metadata file 2017 - 2018 Public Land Survey System......BLM, 2017 Wetlands......BLM, 2017

____0°25′____ 7 MILS





NSN. 7643016372207 NGA REF NO. US GS X 24 K 9 2 9 0