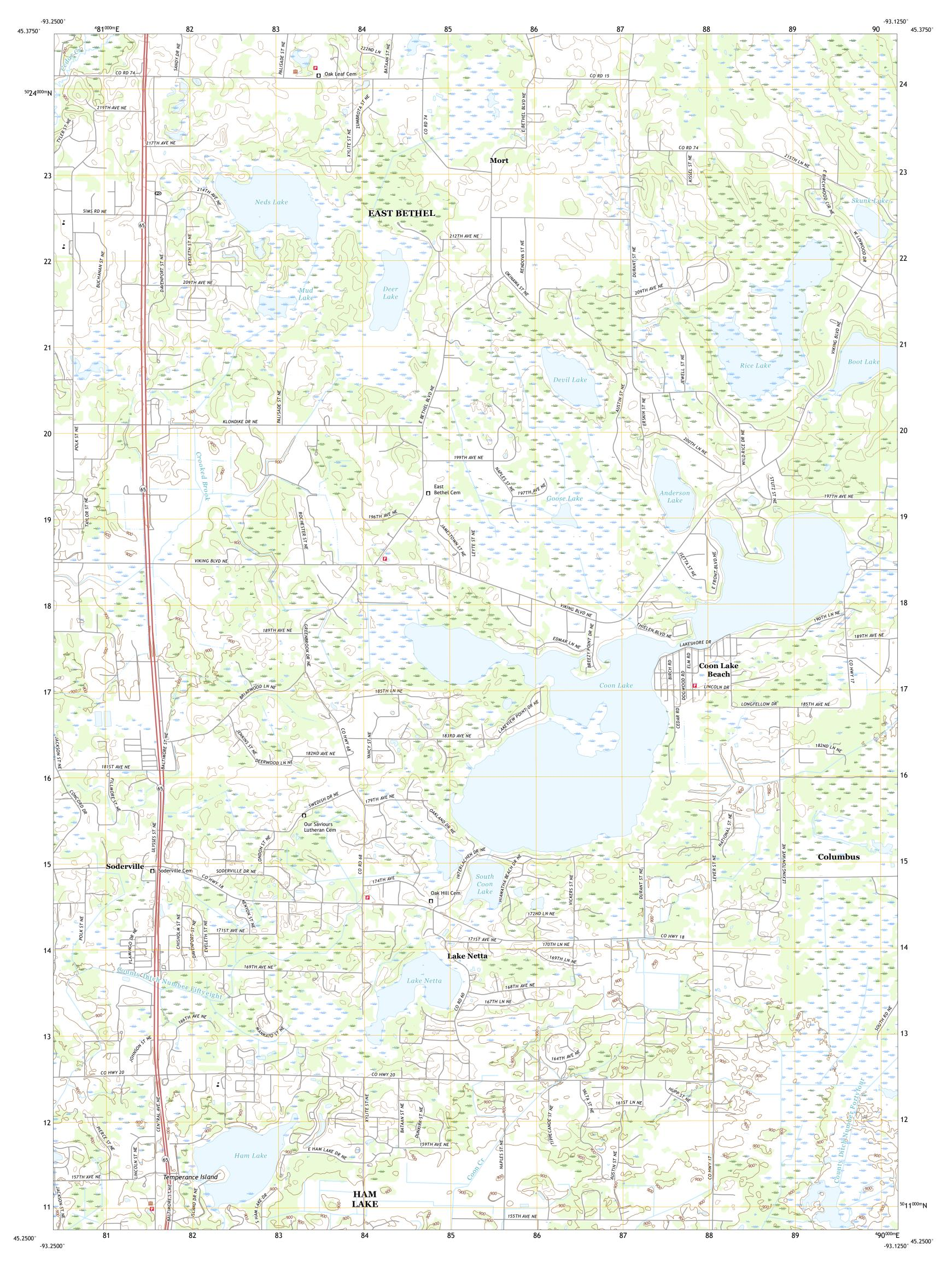

7.5-MINUTE SERIES



Produced by the United States Geological Survey North American Datum of 1983 (NAD83) World Geodetic System of 1984 (WGS84). Projection and 1 000-meter grid:Universal Transverse Mercator, Zone 15T This map is not a legal document. Boundaries may be generalized for this map scale. Private lands within government reservations may not be shown. Obtain permission before entering private lands. NAIP, September 2017 - November 2017
U.S. Census Bureau, 2016
GNIS, 1980 - 2021
Onal Hydrography Dataset, 2001 - 2019
Wational Elevation Dataset, 2016
see metadata file 2019 - 2021
BLM, 2020
Watlands Inventory 2010 Imagery.... Roads..... Names..... Public Land Survey System.....
Wetlands......FWS Nationa

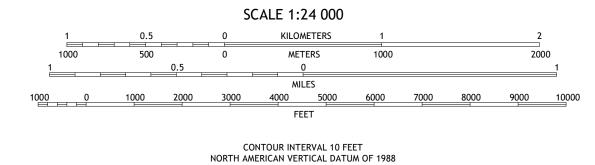
National

Wetlands.....



VL

Grid Zone Designation



This map was produced to conform with the National Geospatial Program US Topo Product Standard.



ADJOINING QUADRANGLES

8 Centerville

