

The National Map US Topo

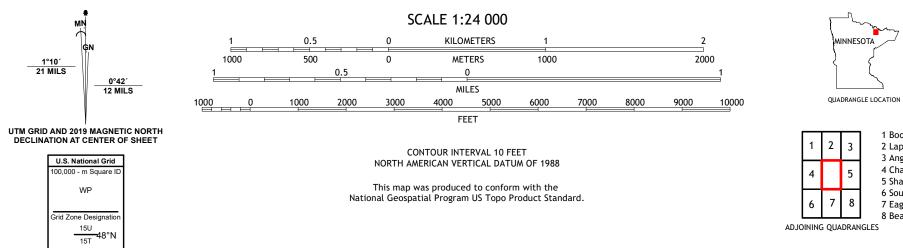
PUTEST SPARE

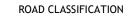
CRAB LAKE QUADRANGLE MINNESOTA - SAINT LOUIS COUNTY 7.5-MINUTE SERIES

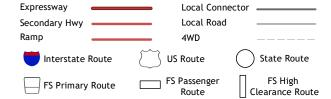


Produced by the United States Geological Survey North American Datum of 1983 (NAD83) World Geodetic System of 1984 (WGS84). Projection and 1 000-meter grid:Universal Transverse Mercator, Zone 15T This map is not a legal document. Boundaries may be generalized for this map scale. Private lands within government reservations may not be shown. Obtain permission before entering private lands.

Imagery.......NAIP, September 2017 - November 2017 Roads.......U.S. Census Bureau, 2013 - 2016 Roads within US Forest Service Lands.......FSTopo Data with limited Forest Service updates, 2013 Names......GNIS, 1980 Hydrography.....National Hydrography Dataset, 2003 - 2018 Contours.....National Elevation Dataset, 2016 Boundaries.....Multiple sources; see metadata file 2017 - 2021 Public Land Survey System......BLM, 2020 Wetlands......FWS National Wetlands Inventory 2011







Check with local Forest Service unit for current travel conditions and restrictions.



1 Bootleg Lake 2 Lapond Lake 3 Angleworm Lake

4 Chad Lake

5 Shagawa Lake 6 Soudan 7 Eagles Nest

8 Bear Island

