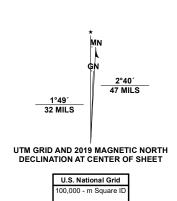
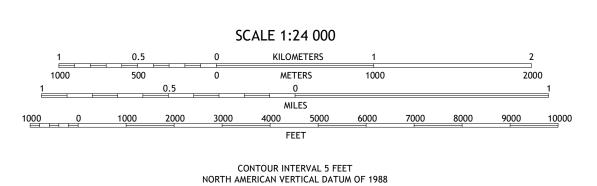


-96.6250°

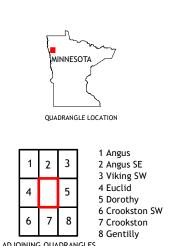


Grid Zone Designati

14U 14T 48°N



This map was produced to conform with the National Geospatial Program US Topo Product Standard.



ADJOINING QUADRANGLES

