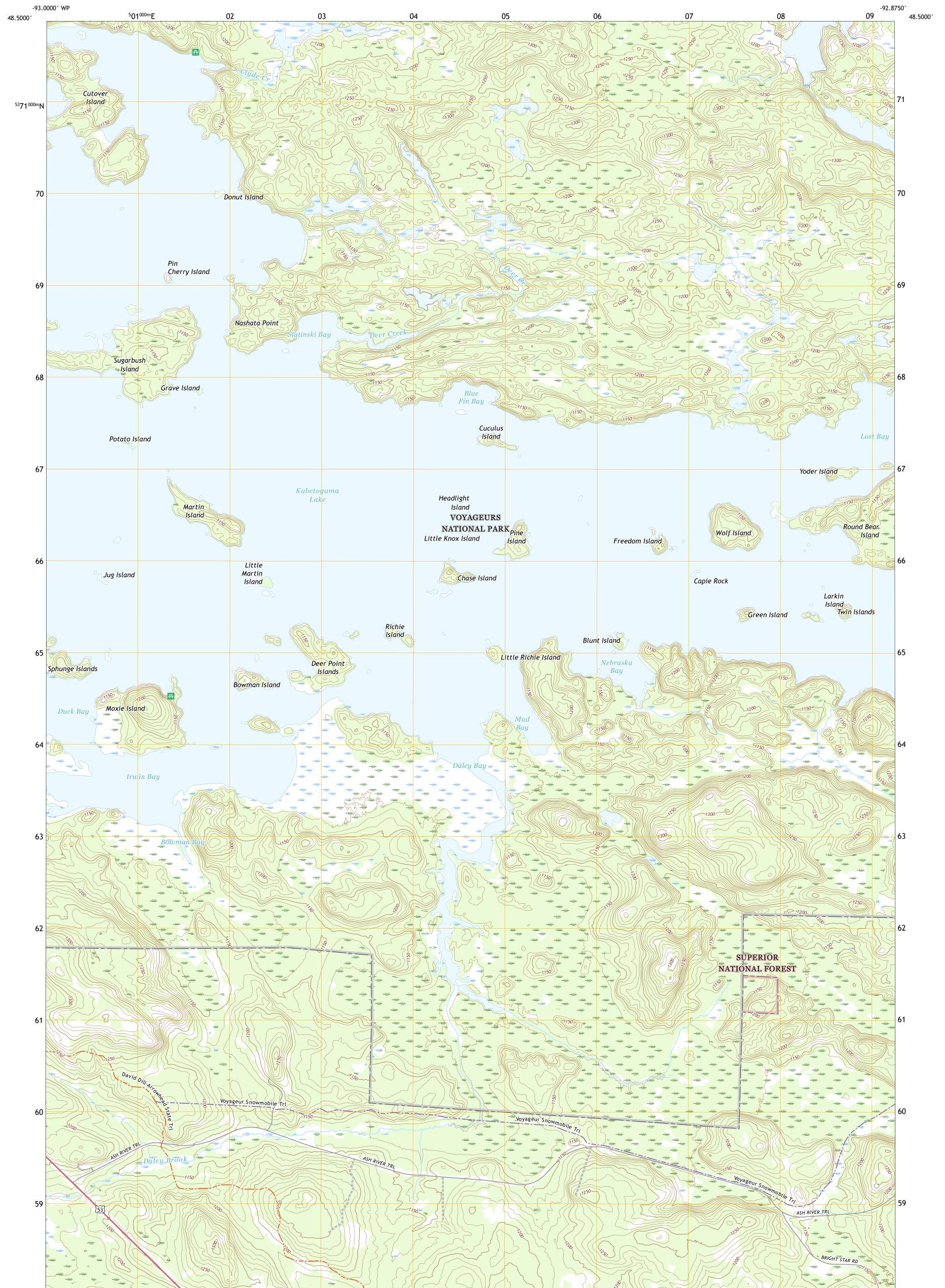




DALEY BAY QUADRANGLE MINNESOTA - SAINT LOUIS COUNTY 7.5-MINUTE SERIES

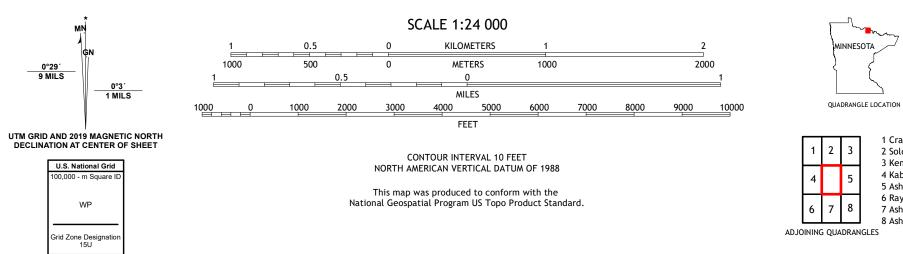
ULS

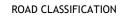




Produced by the United States Geological Survey North American Datum of 1983 (NAD83) World Geodetic System of 1984 (WGS84). Projection and 1 000-meter grid:Universal Transverse Mercator, Zone 15U This map is not a legal document. Boundaries may be generalized for this map scale. Private lands within government reservations may not be shown. Obtain permission before entering private lands.

Imagery.....NAIP, July 2017 - November 2017 Roads.....U.S. Census Bureau, 2016 Roads within US Forest Service Lands......FSTopo Data







Check with local Forest Service unit for current travel conditions and restrictions.



2022

1 Cranberry Bay

2 Soldier Point

3 Kempton Bay 4 Kabetogama 5 Ash River NE

6 Ray SE

7 Ash River SW 8 Ash River SE