


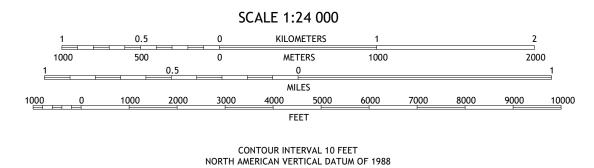
National

Wetlands.....

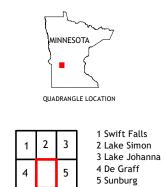


UL

Grid Zone Designation



This map was produced to conform with the National Geospatial Program US Topo Product Standard.



ADJOINING QUADRANGLES

6 Murdock

8 Pennock

7 Kerkhoven

