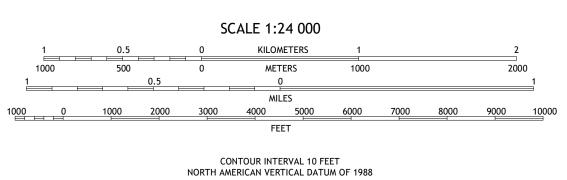


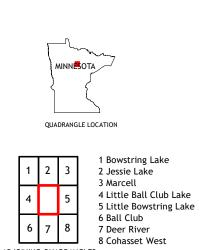
Grid Zone Designation
15T

47.3750°

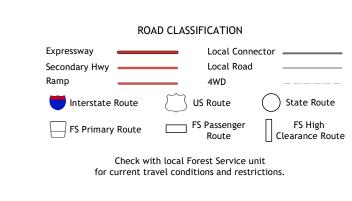
-93.8750°



This map was produced to conform with the National Geospatial Program US Topo Product Standard.



ADJOINING QUADRANGLES



443<sup>000m</sup>E

-93.7500° 47.3750°

