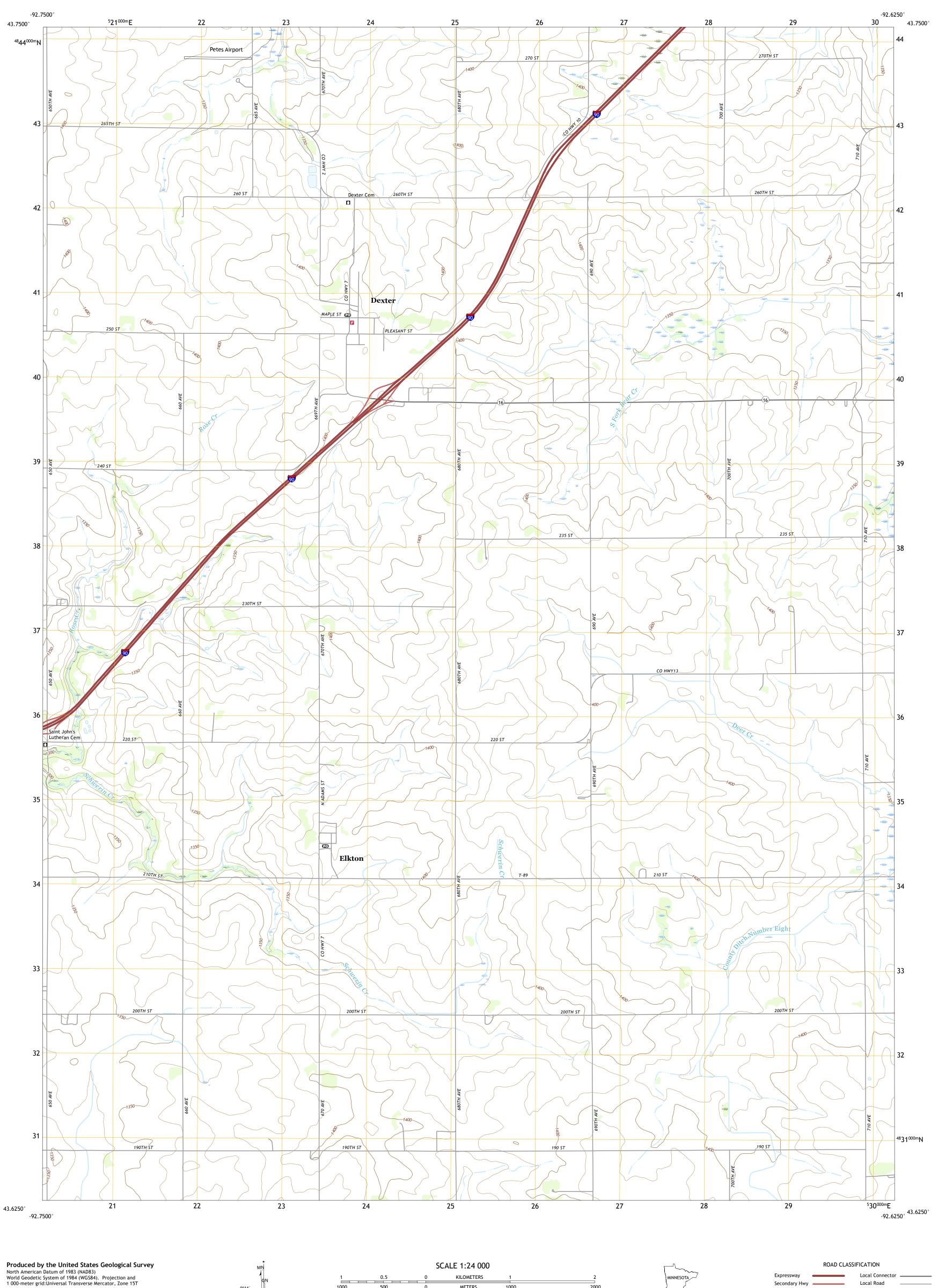
7.5-MINUTE SERIES





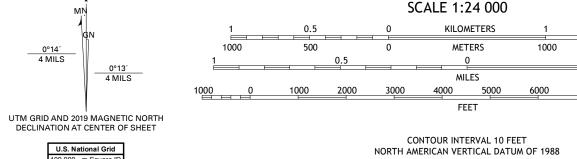
U.S. National Grid 100,000 - m Square ID

WJ

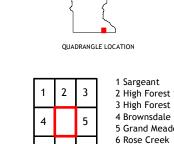
Grid Zone Designatio 15T

This map is not a legal document. Boundaries may be generalized for this map scale. Private lands within government reservations may not be shown. Obtain permission before

entering private lands.



This map was produced to conform with the National Geospatial Program US Topo Product Standard, 2011. A metadata file associated with this product is draft version 0.6.18



2000

Secondary Hwy

Interstate Route

Ramp

Local Road

State Route

4WD

US Route