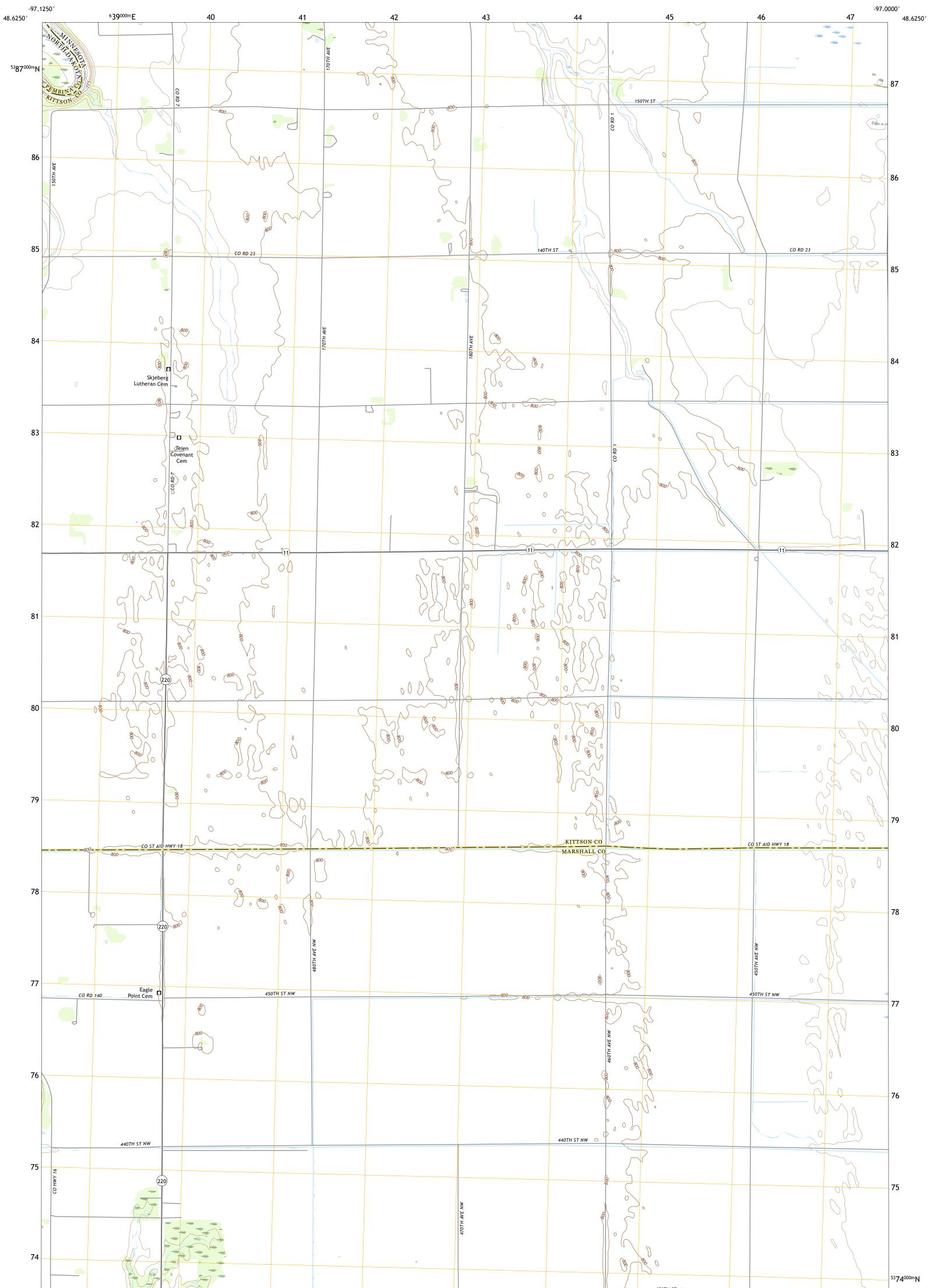





DRAYTON SE QUADRANGLE MINNESOTA - NORTH DAKOTA 7.5-MINUTE SERIES





Produced by the United States Geological Survey North American Datum of 1983 (NAD83) World Geodetic System of 1984 (WGS84). Projection and 1 000-meter grid:Universal Transverse Mercator, Zone 14U This map is not a legal document. Boundaries may be generalized for this map scale. Private lands within government reservations may not be shown. Obtain permission before entering private lands.

 Imagery......NAIP, July 2017 - July 2020

 Roads......Naipersteine
 U.S. Census Bureau, 2016

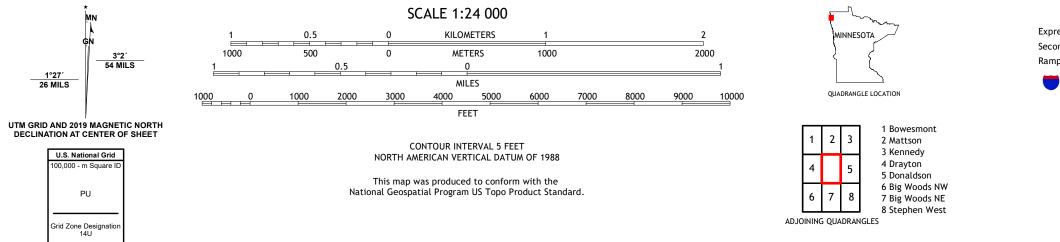
 Names......GNIS, Not Available


 Hydrography.....National Hydrography Dataset, 2004 - 2018

 Contours......National Elevation Dataset, 2011

 Boundaries......Multiple sources; see metadata file 2019 - 2021

 Public Land Survey System.......FWS National Wetlands Inventory 1979 - 2010





DRAYTON SE, MN, ND

2022

