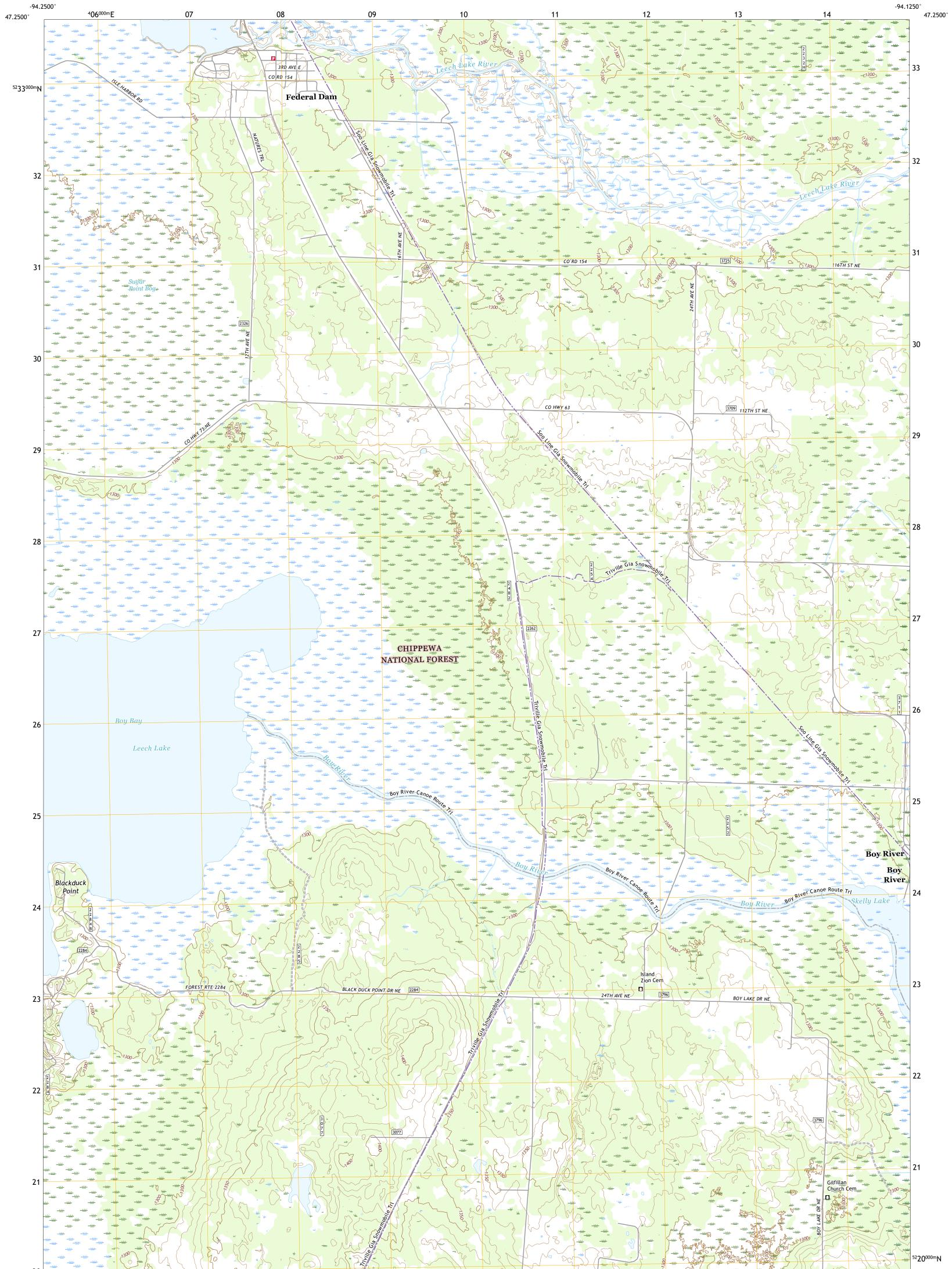


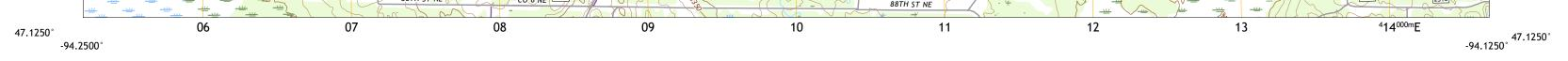


USSEST SEPARCE USSEST

FEDERAL DAM QUADRANGLE MINNESOTA - CASS COUNTY 7.5-MINUTE SERIES

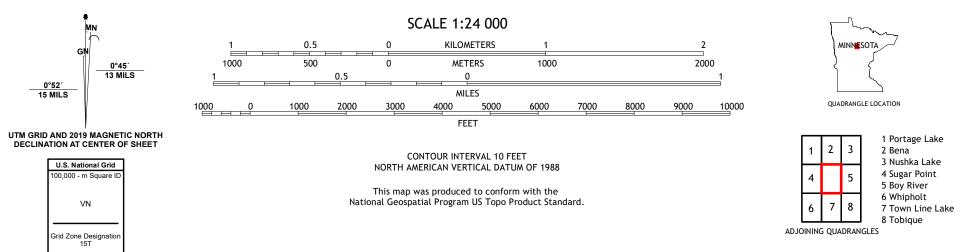


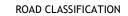
20 88TH ST NE



Produced by the United States Geological Survey North American Datum of 1983 (NAD83) World Geodetic System of 1984 (WGS84). Projection and 1 000-meter grid:Universal Transverse Mercator, Zone 15T This map is not a legal document. Boundaries may be generalized for this map scale. Private lands within government reservations may not be shown. Obtain permission before entering private lands.

Imagery......NAIP, August 2017 - November 2017 Roads......U.S. Census Bureau, 2013 - 2016 Roads within US Forest Service Lands.......FSTopo Data with limited Forest Service updates, 2013 Names.......GNIS, 1980 - 2021 Hydrography......Sustain Hydrography Dataset, 2002 - 2018 Contours......National Hydrography Dataset, 2016 Boundaries......Multiple sources; see metadata file 2017 - 2021 Public Land Survey System.......BLM, 2020 Wetlands.....FWS National Wetlands Inventory 1981







Check with local Forest Service unit for current travel conditions and restrictions.



