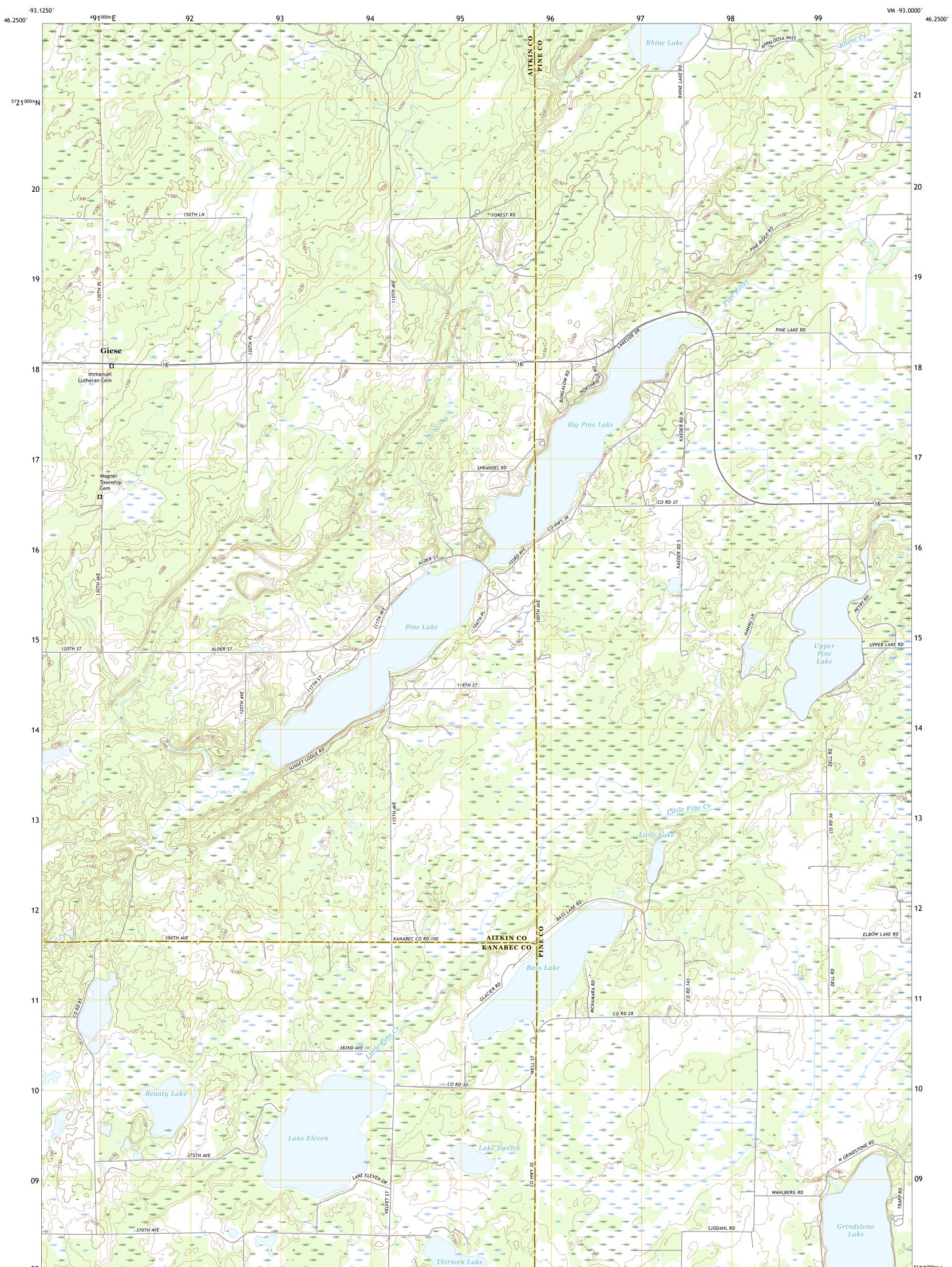
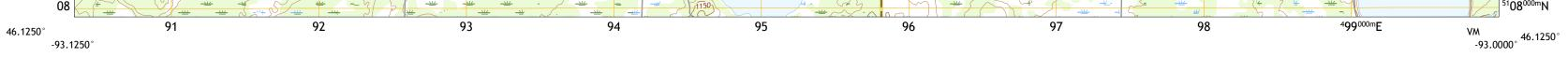
U.S. DEPAR U.S. U.S.

U.S. DEPARTMENT OF THE INTERIOR U.S. GEOLOGICAL SURVEY



GIESE QUADRANGLE MINNESOTA 7.5-MINUTE SERIES





Produced by the United States Geological Survey North American Datum of 1983 (NAD83) World Geodetic System of 1984 (WGS84). Projection and 1 000-meter grid:Universal Transverse Mercator, Zone 15T This map is not a legal document. Boundaries may be generalized for this map scale. Private lands within government reservations may not be shown. Obtain permission before entering private lands.

 Imagery......NAIP, July 2017 - November 2017

 Roads......NAIP, July 2017 - November 2017

 Roads......Naional U.S. Census Bureau, 2016

 Names......GNIS, 1980 - 2018

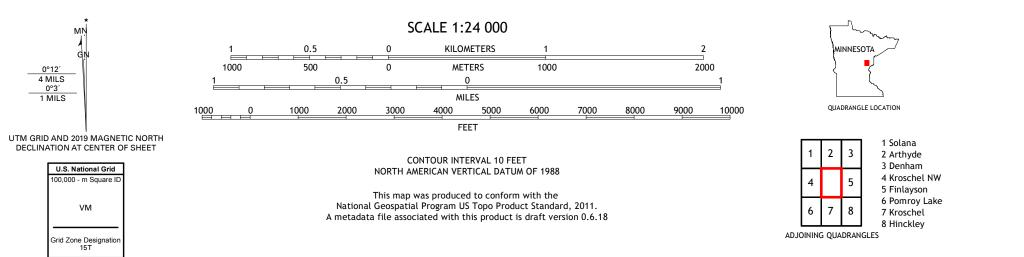
 Hydrography......National Hydrography Dataset, 2002 - 2018

 Contours.....National Elevation Dataset, 2013 - 2016

 Boundaries.....Multiple sources; see metadata file 2017 - 2018

 Public Land Survey System......BLM, 2017

 Wetlands......FWS National Wetlands Inventory 1981 - 1984





GIESE, MN

2019

