

1°45′ 31 MILS

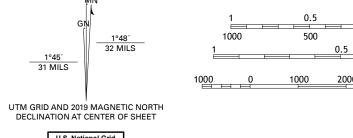
U.S. National Grid 100,000 - m Square ID

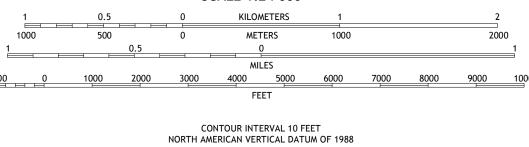
UL

Grid Zone Designation

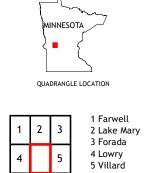
generalized for this map scale. Private lands within government reservations may not be shown. Obtain permission before

entering private lands.





This map was produced to conform with the National Geospatial Program US Topo Product Standard, 2011. A metadata file associated with this product is draft version 0.6.18



ADJOINING QUADRANGLES

6 Starbuck

7 Lake Minnewaska 8 Terrace

