
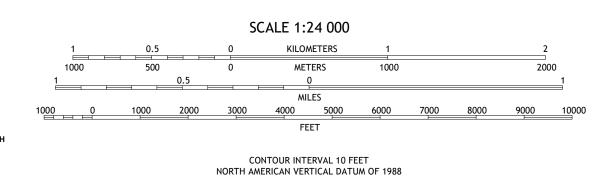


46.7500°

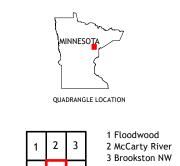


WM

Grid Zone Designation



This map was produced to conform with the National Geospatial Program US Topo Product Standard.



ADJOINING QUADRANGLES

4 Prairie Lake 5 Martin Lake 6 Cromwell West 7 Cromwell East

8 Sawyer



<sup>5</sup>19<sup>000m</sup>E -92.7500° <sup>46.7500°</sup>