
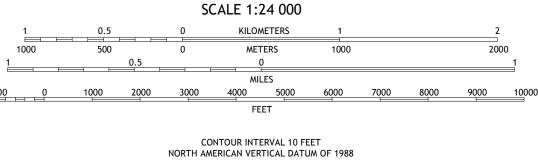




North American Datum of 1983 (NAD83) World Geodetic System of 1984 (WGS84). Projection and 1 000-meter grid:Universal Transverse Mercator, Zone 15T

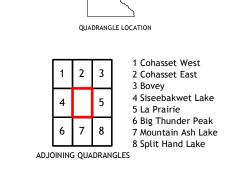


Grid Zone Designati 15T



This map was produced to conform with the National Geospatial Program US Topo Product Standard, 2011.

A metadata file associated with this product is draft version 0.6.18



Secondary Hwy

Interstate Route

Ramp

Local Road

State Route

4WD

US Route