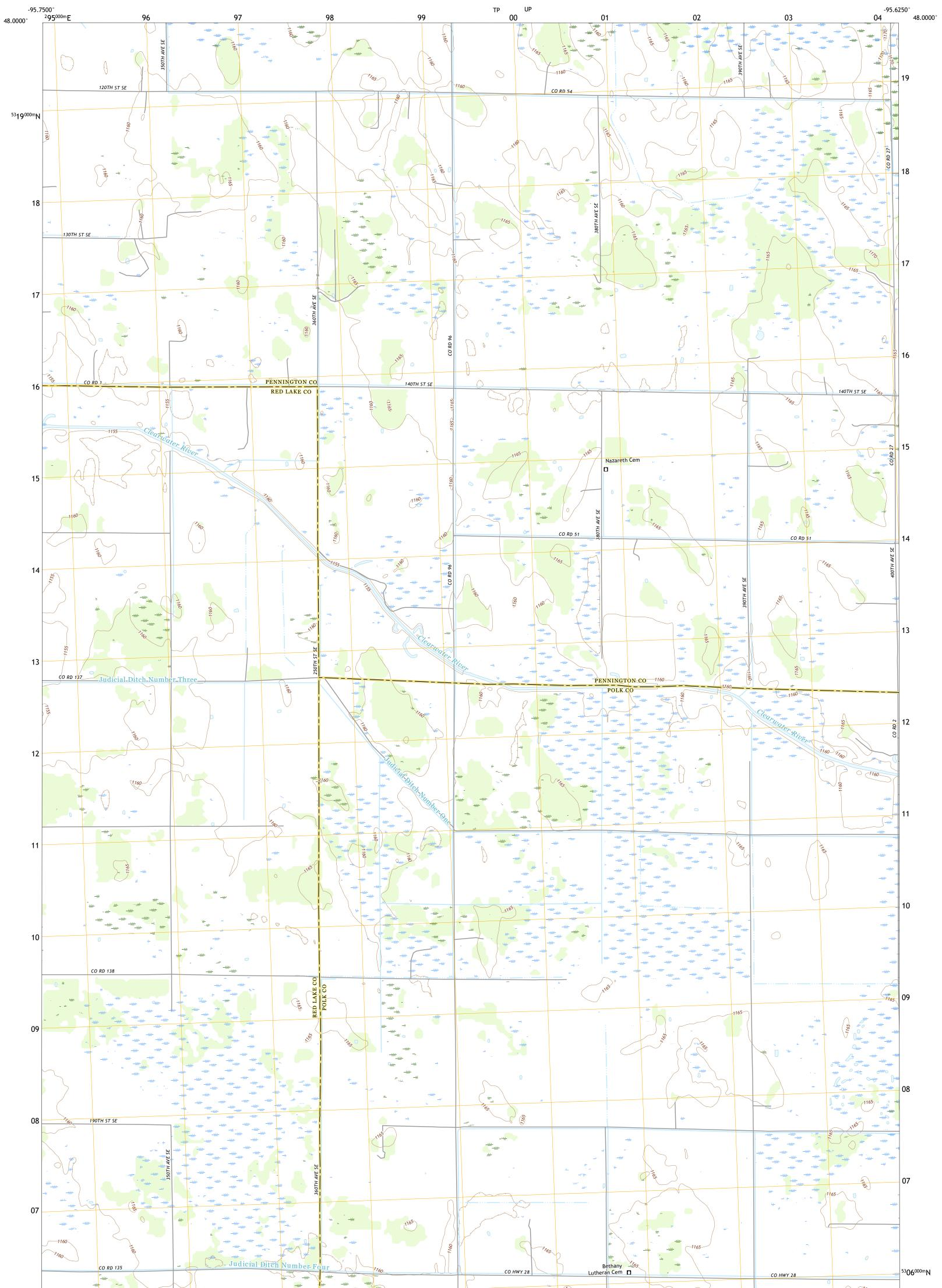





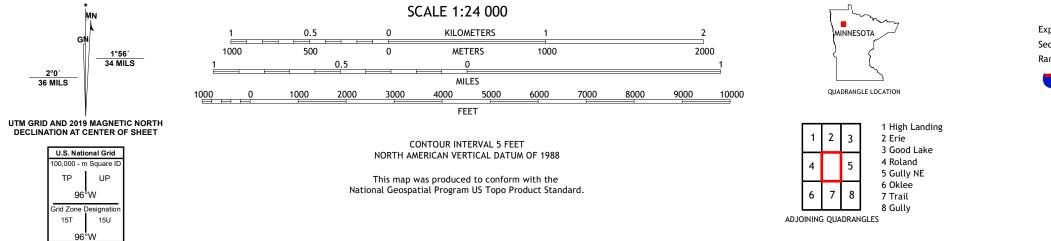
GULLY NW QUADRANGLE MINNESOTA 7.5-MINUTE SERIES





**Produced by the United States Geological Survey** North American Datum of 1983 (NAD83) World Geodetic System of 1984 (WGS84). Projection and 1 000-meter grid:Universal Transverse Mercator, Zone 15T This map is not a legal document. Boundaries may be generalized for this map scale. Private lands within government reservations may not be shown. Obtain permission before entering private lands.

Imagery..... Roads..... Names..... .....NAIP, August 2017 - November 2017 U.S. Census Bureau, 2016 .....GNIS, Not Available ....  2°0´ 36 MILS







2022