
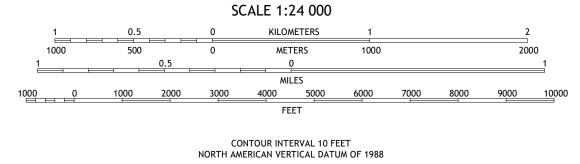


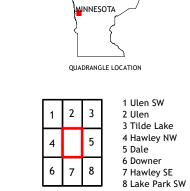
Produced by the United States Geological Survey



PS QS



This map was produced to conform with the National Geospatial Program US Topo Product Standard.



ADJOINING QUADRANGLES