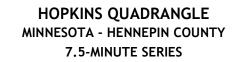
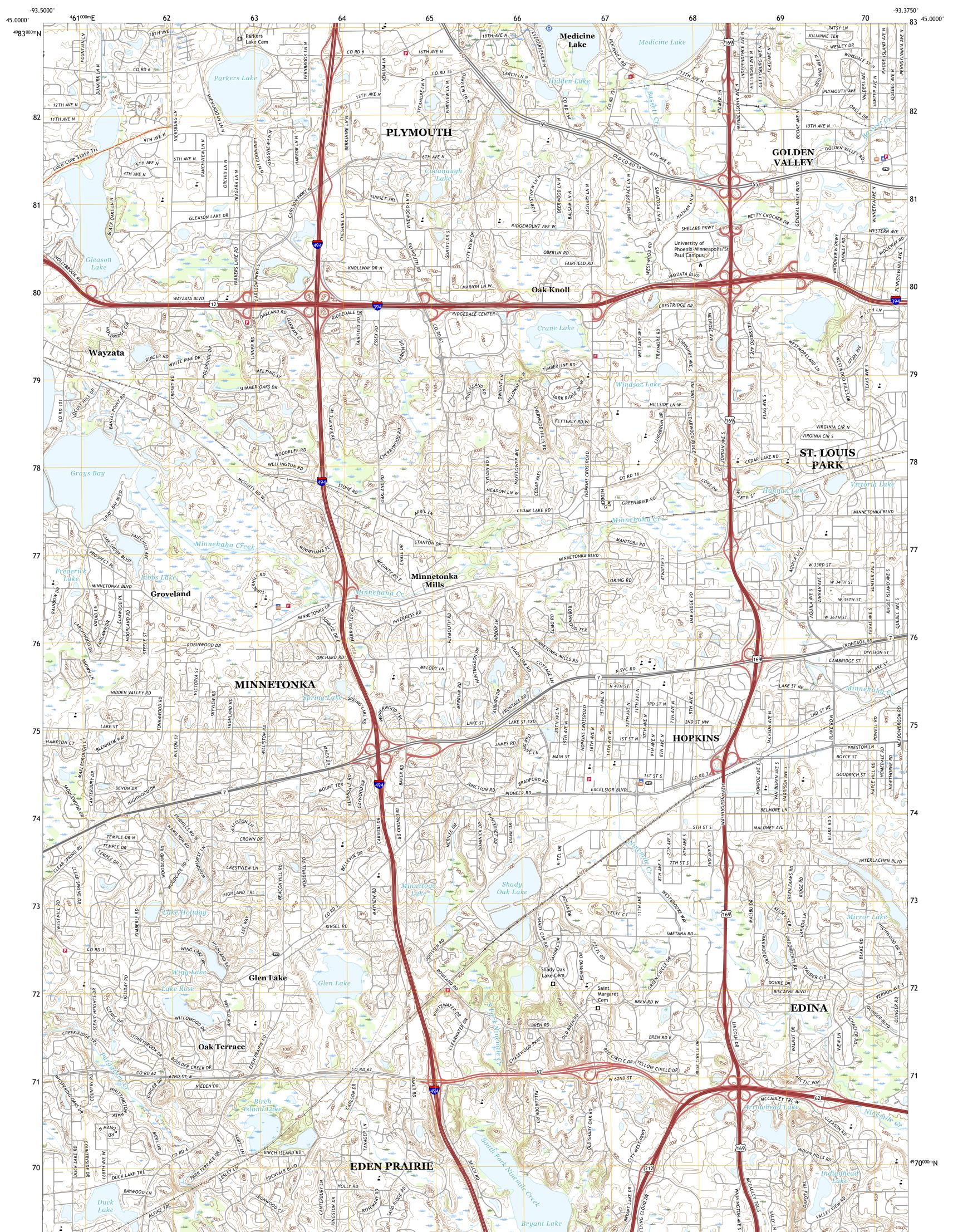


## U.S. DEPARTMENT OF THE INTERIOR U.S. GEOLOGICAL SURVEY



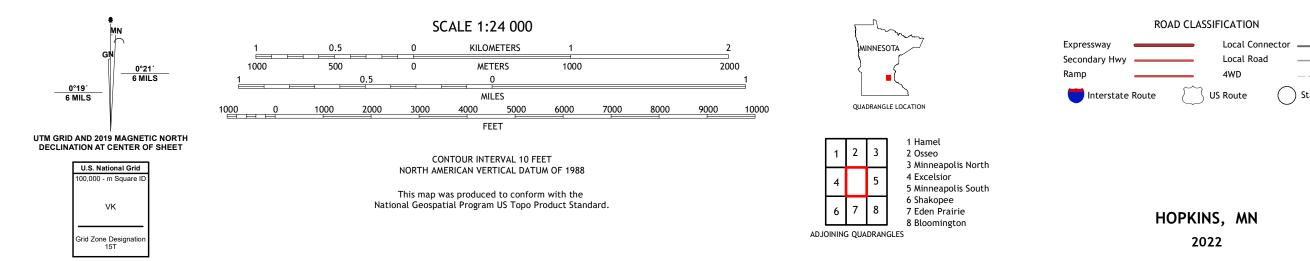






**Produced by the United States Geological Survey** North American Datum of 1983 (NAD83) World Geodetic System of 1984 (WGS84). Projection and 1 000-meter grid:Universal Transverse Mercator, Zone 15T This map is not a legal document. Boundaries may be generalized for this map scale. Private lands within government reservations may not be shown. Obtain permission before entering private lands.

ImageryNAIP, October 2017 - November 2017RoadsU.S.CensusBureau,2016NamesGNIS, 1980 - 2021HydrographyDataset, 2001 - 2019ContoursNationalHydrography Dataset,2010BoundariesMultiple sources; see metadata file 2019 - 2021PublicLandSurveySystemBLM,WetlandsInventory2010





State Route