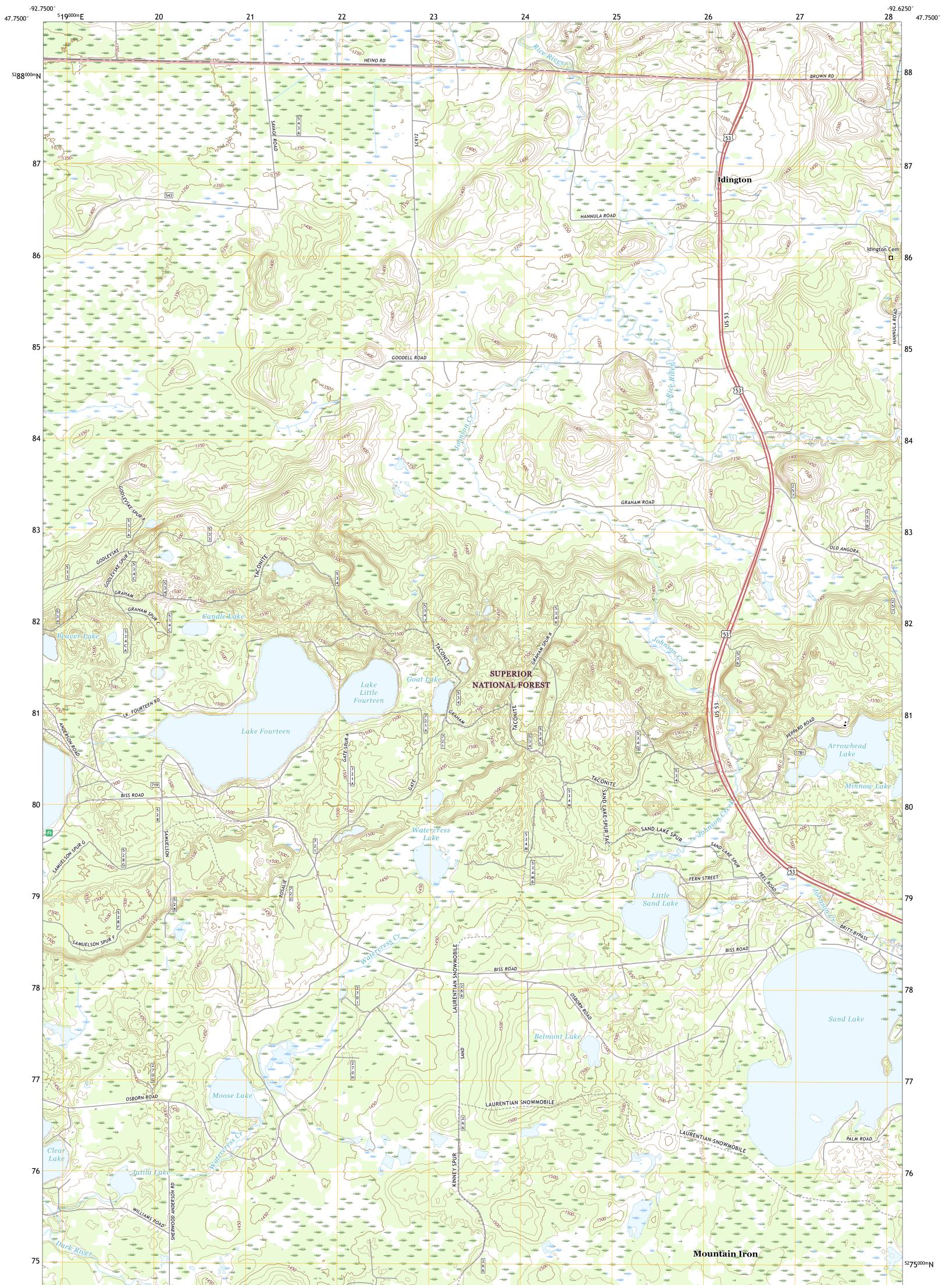




UTSIST STRUCT


IDINGTON QUADRANGLE MINNESOTA - SAINT LOUIS COUNTY 7.5-MINUTE SERIES

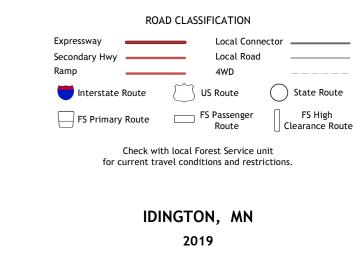




**Produced by the United States Geological Survey** North American Datum of 1983 (NAD83) World Geodetic System of 1984 (WGS84). Projection and 1 000-meter grid:Universal Transverse Mercator, Zone 15T This map is not a legal document. Boundaries may be generalized for this map scale. Private lands within government reservations may not be shown. Obtain permission before entering private lands.

.....NAIP, July 2017 - November 2017 Imagery..... Roads.....  0°43′ 13 MILS





## NSN. 7 6 4 3 0 1 6 3 7 2 6 3 1 NGA REF NO. US GS X 2 4 K 2 1 6 9 8