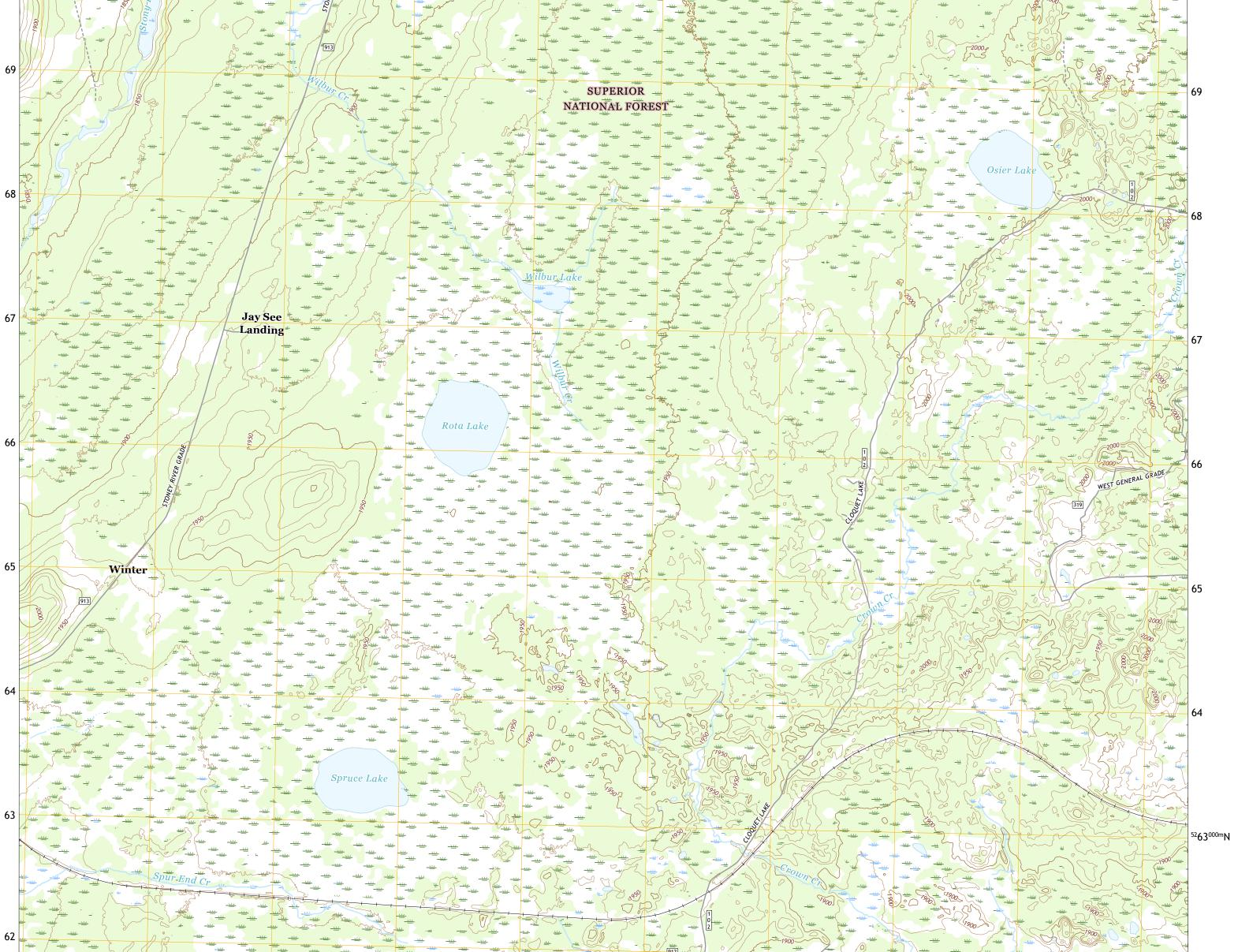




73

72





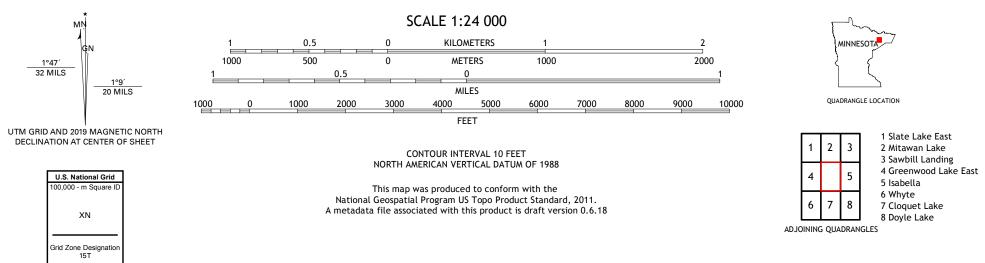
Produced by the United States Geological Survey North American Datum of 1983 (NAD83) World Geodetic System of 1984 (WGS84). Projection and 1 000-meter grid:Universal Transverse Mercator, Zone 15T This map is not a legal document. Boundaries may be generalized for this map scale. Private lands within government reservations may not be shown. Obtain permission before entering private lands.

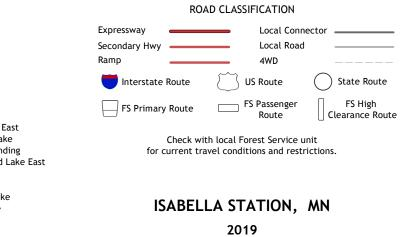
73

70

Imagery......NAIP, August 2017 - November 2017 Roads......U.S. Census Bureau, Not Available Roads within US Forest Service Lands.......FSTopo Data with limited Forest Service updates, 2013 Names.......GNIS, 1980 - 2018 Hydrography......National Hydrography Dataset, 2003 - 2018 Contours.....Nultiple sources; see metadata file 2017 - 2018 Public Land Survey System......BLM, 2017 Wetlands......BLM, 2011

1°47′ 32 MILS





NSN. 7 6 4 3 0 1 6 3 7 2 6 4 0 NGA REF NO. US GSX 2 4 K 2 2 1 3 6