
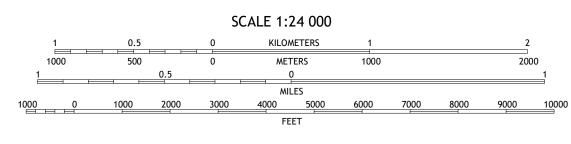


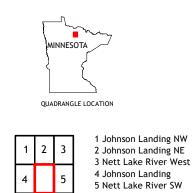
Produced by the United States Geological Survey
North American Datum of 1983 (NAD83)
World Geodetic System of 1984 (WGS84). Projection and
1 000-meter grid:Universal Transverse Mercator, Zone 15U\15T This map is not a legal document. Boundaries may be generalized for this map scale. Private lands within government reservations may not be shown. Obtain permission before entering private lands. 

**U.S. GEOLOGICAL SURVEY** 



Grid Zone Designati 15U 15T 48°N





ADJOINING QUADRANGLES

6 Effie NW 7 Craigville 8 Deer Lake NW

