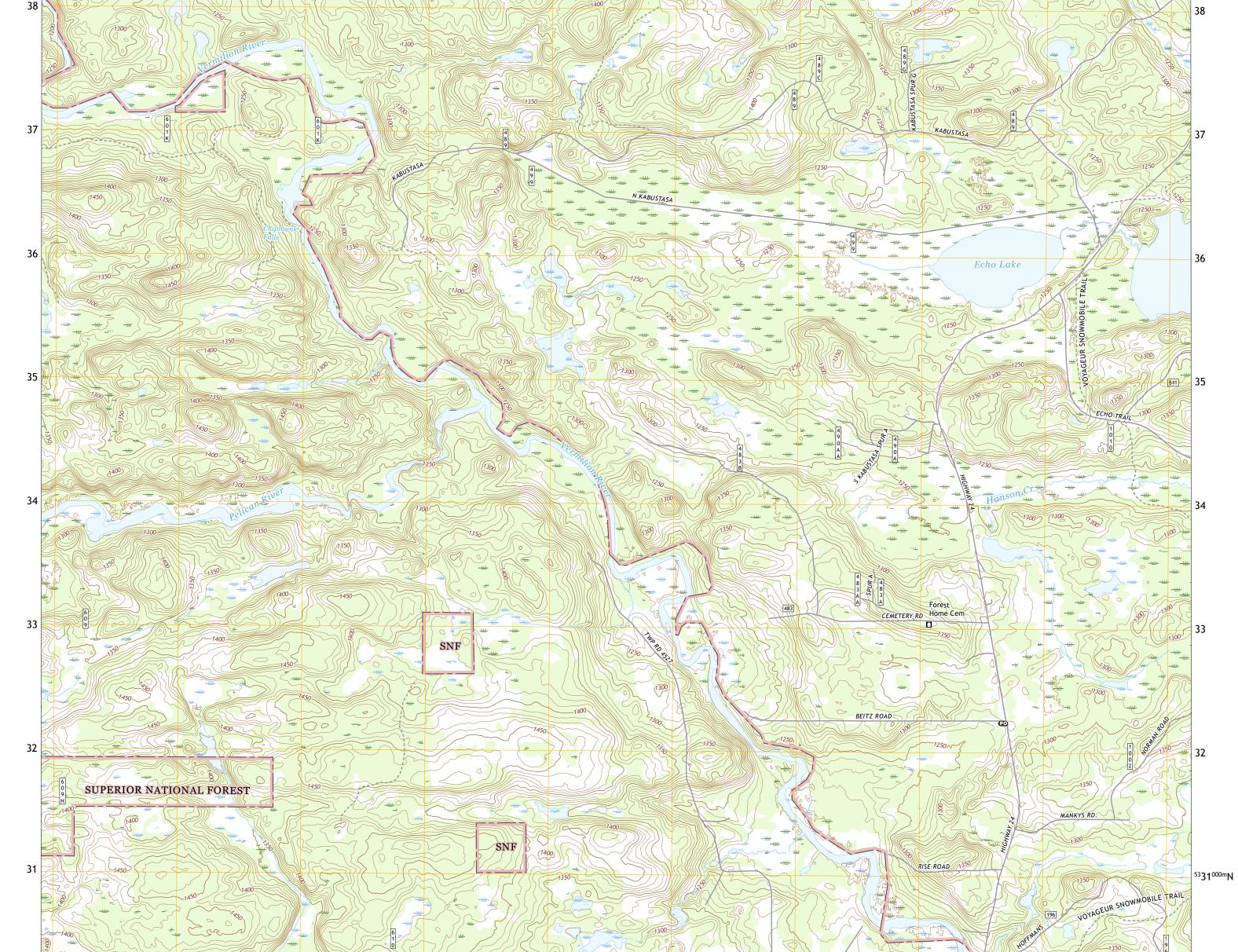


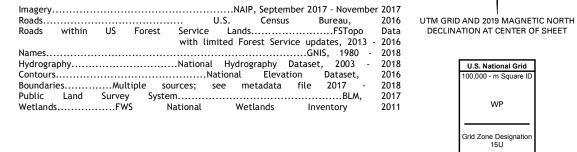
SUPERIOR NATIONAL FOREST





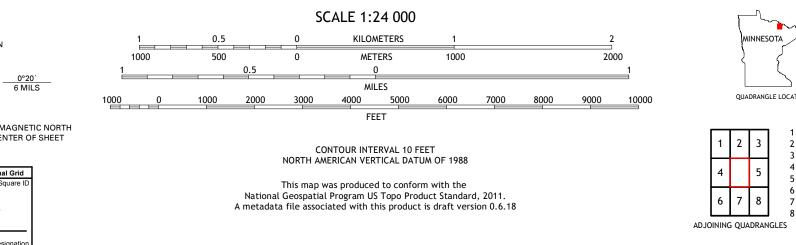
Produced by the United States Geological Survey North American Datum of 1983 (NAD83) World Geodetic System of 1984 (WGS84). Projection and 1 000-meter grid:Universal Transverse Mercator, Zone 15U This map is not a legal document. Boundaries may be generalized for this map scale. Private lands within government reservations may not be shown. Obtain permission before entering private lands.

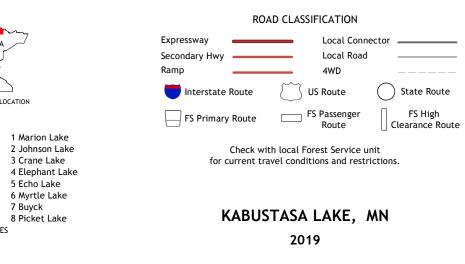
39



MN

0°54′ 16 MILS





QUADRANGLE LOCATION

3 Crane Lake

6 Myrtle Lake 7 Buyck

8 Picket Lake

2 3

5

7.5-MINUTE SERIES

48.2500°

-92.5000° 37

43

42

41

GOLD

NSN. 7643016372681