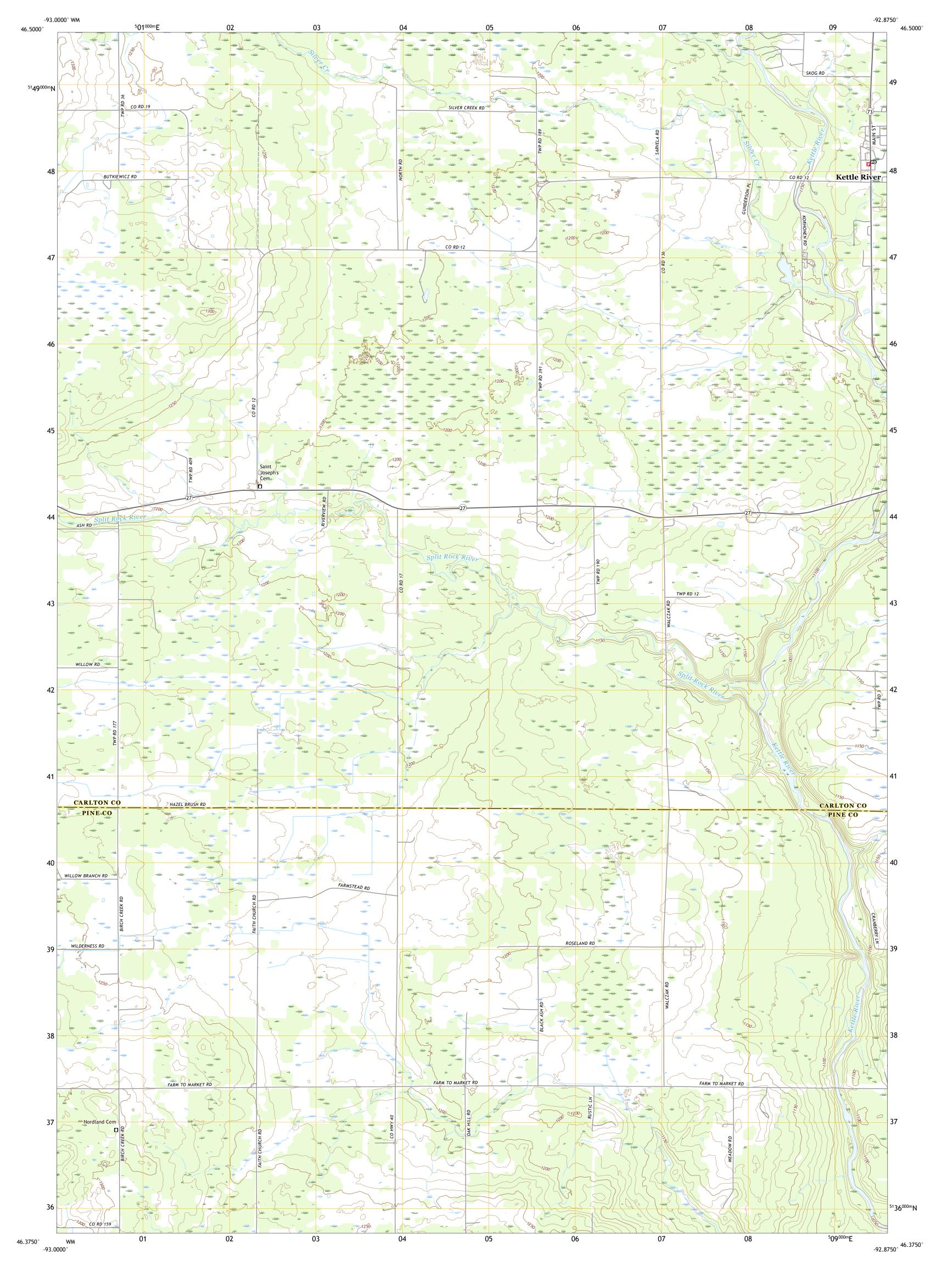
7.5-MINUTE SERIES





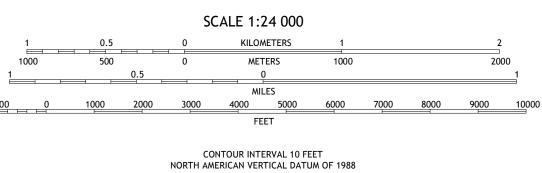
Produced by the United States Geological Survey

UTM GRID AND 2019 MAGNETIC NORTH DECLINATION AT CENTER OF SHEET

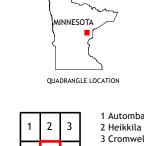
U.S. National Grid
100,000 - m Square ID

WM

Grid Zone Designation



This map was produced to conform with the National Geospatial Program US Topo Product Standard, 2011. A metadata file associated with this product is draft version 0.6.18



ROAD CLASSIFICATION

US Route

Secondary Hwy

Interstate Route

Ramp

Local Road

State Route

4WD