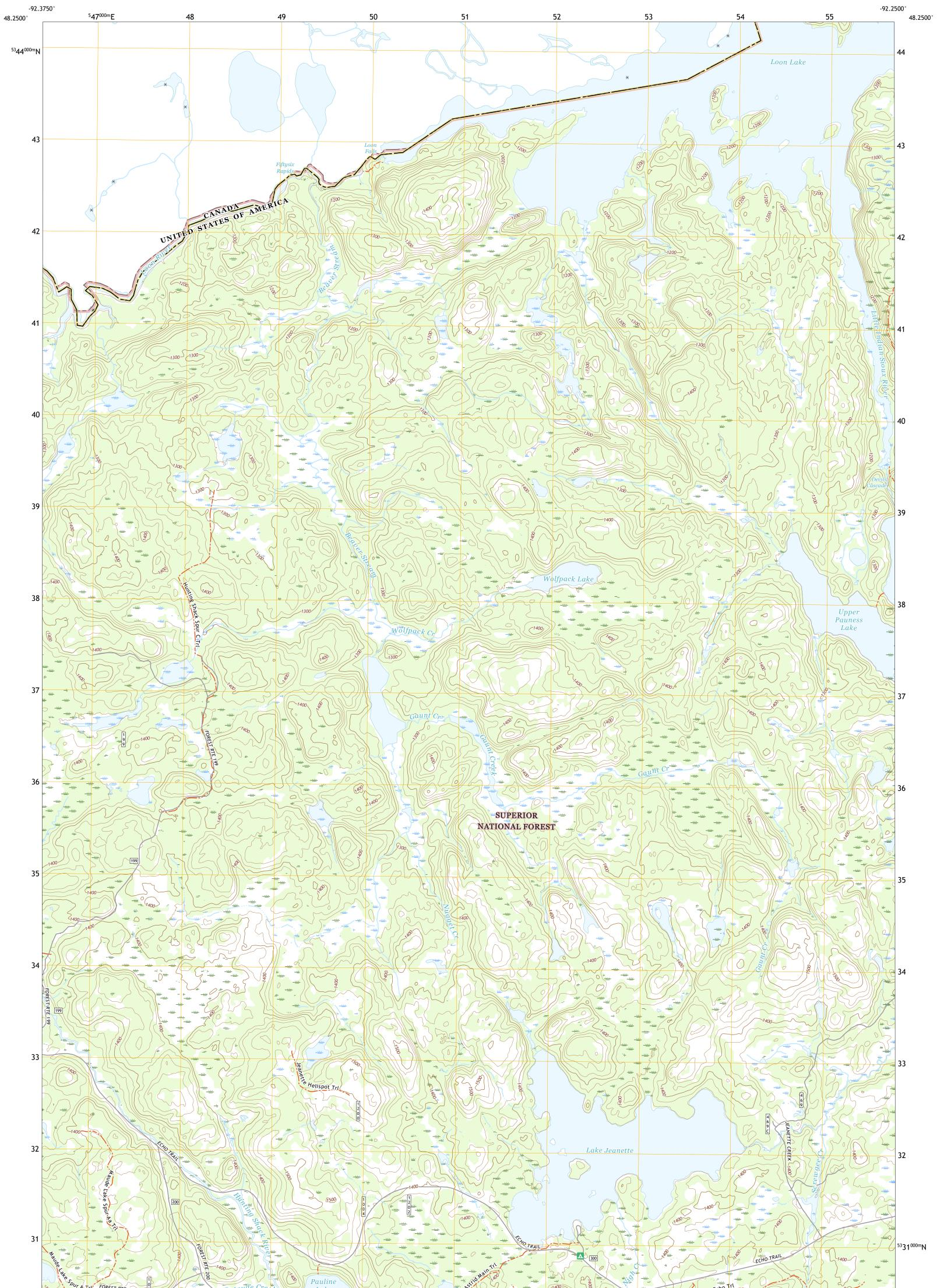


The National Map US Topo

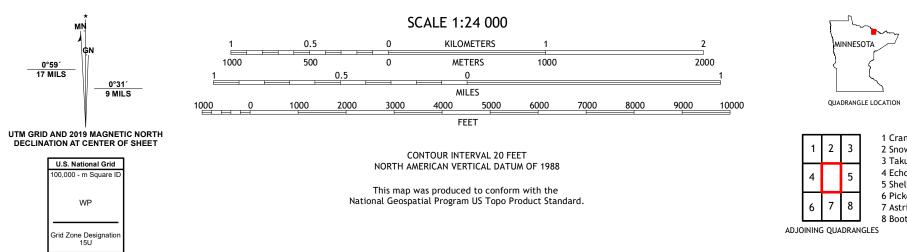
ULST SPACE

LAKE JEANETTE QUADRANGLE MINNESOTA - SAINT LOUIS COUNTY 7.5-MINUTE SERIES






Produced by the United States Geological Survey North American Datum of 1983 (NAD83) World Geodetic System of 1984 (WGS84). Projection and 1 000-meter grid:Universal Transverse Mercator, Zone 15U This map is not a legal document. Boundaries may be generalized for this map scale. Private lands within government reservations may not be shown. Obtain permission before entering private lands.







Check with local Forest Service unit for current travel conditions and restrictions.

1 Crane Lake

4 Echo Lake 5 Shell Lake

6 Picket Lake 7 Astrid Lake

8 Bootleg Lake

2 Snow Bay 3 Takucmich Lake



