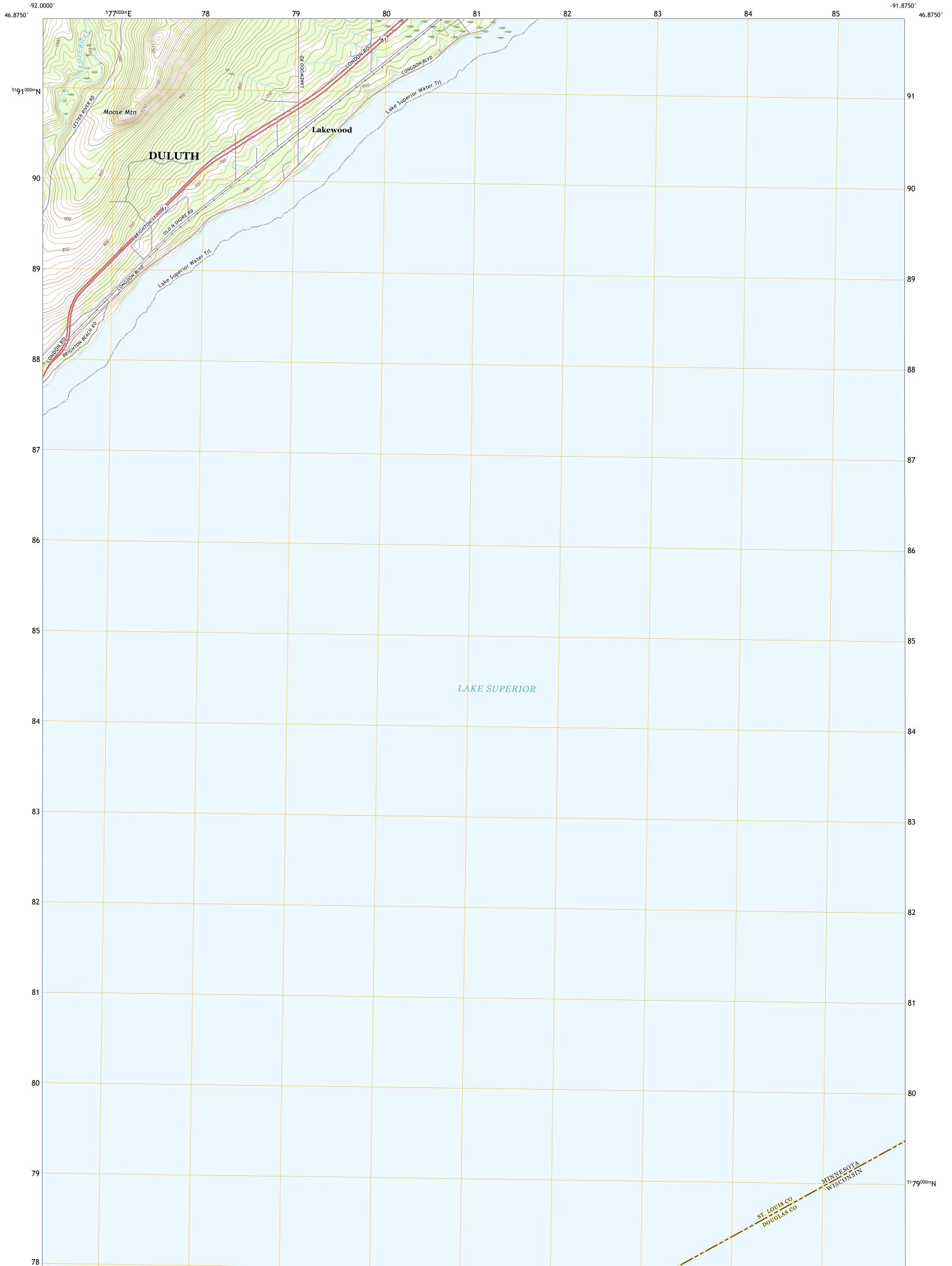





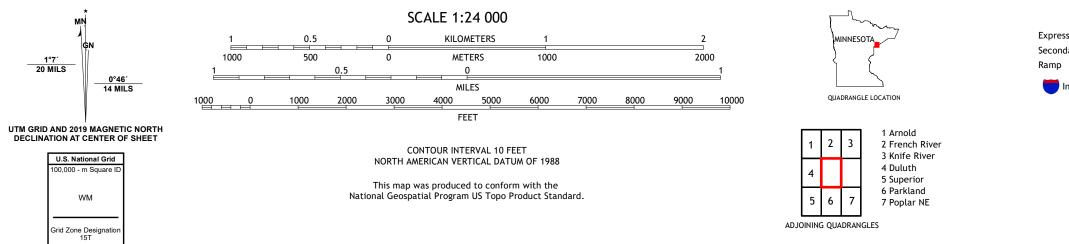
LAKEWOOD QUADRANGLE MINNESOTA - WISCONSIN 7.5-MINUTE SERIES





Produced by the United States Geological Survey North American Datum of 1983 (NAD83) World Geodetic System of 1984 (WGS84). Projection and 1 000-meter grid:Universal Transverse Mercator, Zone 15T This map is not a legal document. Boundaries may be generalized for this map scale. Private lands within government reservations may not be shown. Obtain permission before entering private lands.

1°7′ 20 MILS



ROAD CLASSIFICATION Local Connector Expressway Local Road Secondary Hwy 🗕 _____ ____ Ramp 4WD US Route State Route 🛑 Interstate Route

LAKEWOOD, MN, WI

2022

