


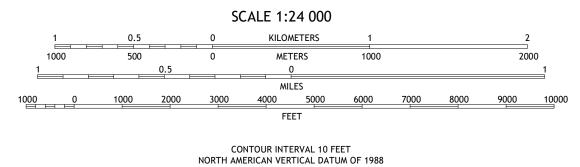
U.S. DEPARTMENT OF THE INTERIOR

**U.S. GEOLOGICAL SURVEY** 

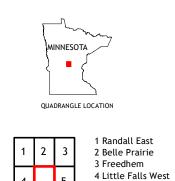


UL

Grid Zone Designati 15T



This map was produced to conform with the National Geospatial Program US Topo Product Standard.



ADJOINING QUADRANGLES

5 Pierz Lake

6 Bowlus

7 Royalton

8 Rice

