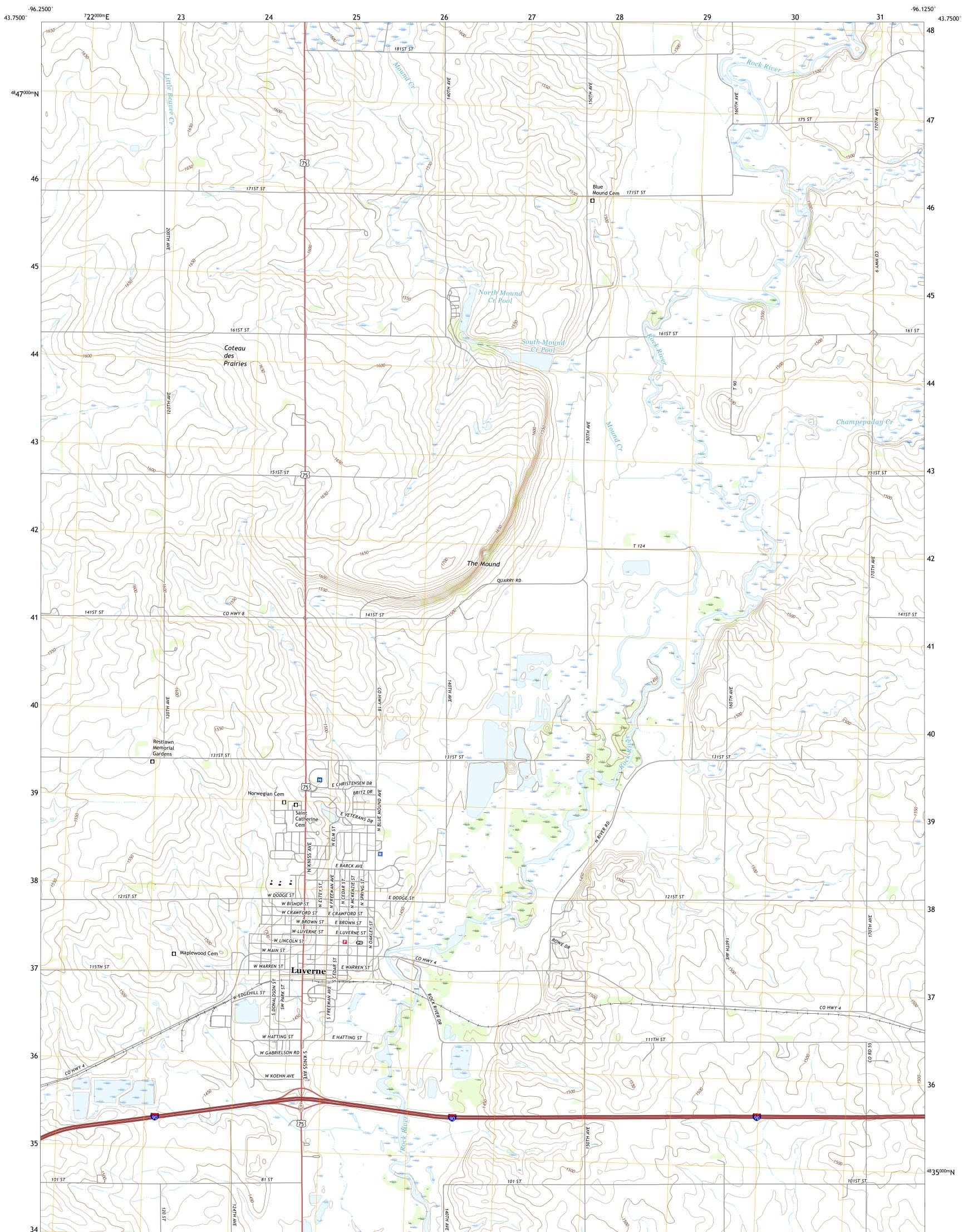
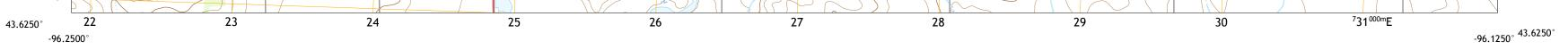


U.S. GEOLOGICAL SURVEY

The National Map US Topo

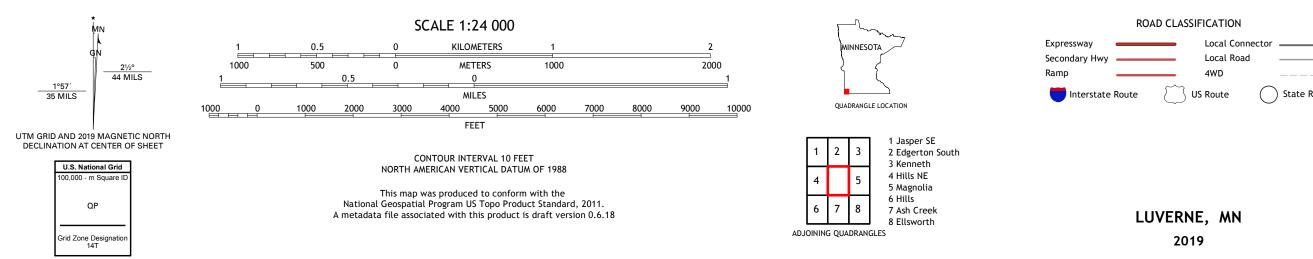
LUVERNE QUADRANGLE MINNESOTA - ROCK COUNTY 7.5-MINUTE SERIES





Produced by the United States Geological Survey North American Datum of 1983 (NAD83) World Geodetic System of 1984 (WGS84). Projection and 1 000-meter grid:Universal Transverse Mercator, Zone 14T This map is not a legal document. Boundaries may be generalized for this map scale. Private lands within government reservations may not be shown. Obtain permission before entering private lands.

..........NAIP, September 2017 - November 2017 U.S. Census Bureau, 2016GNIS, 1980 - 2019 onal Hydrography Dataset, 1899 - 2018 ...National Elevation Dataset, 2013 see metadata file 2017 - 2018BLM, 2017 Imagery.... Roads..... Names.....National Hydrography Dataset, 1899National Elevation Dataset,Multiple sources; see metadata file 2017 -Hydrography..... Contours...... Boundaries..... Public Land Survey System..... Wetlands......FWS Nationa National Wetlands Wetlands..... Inventory 2011



State Route