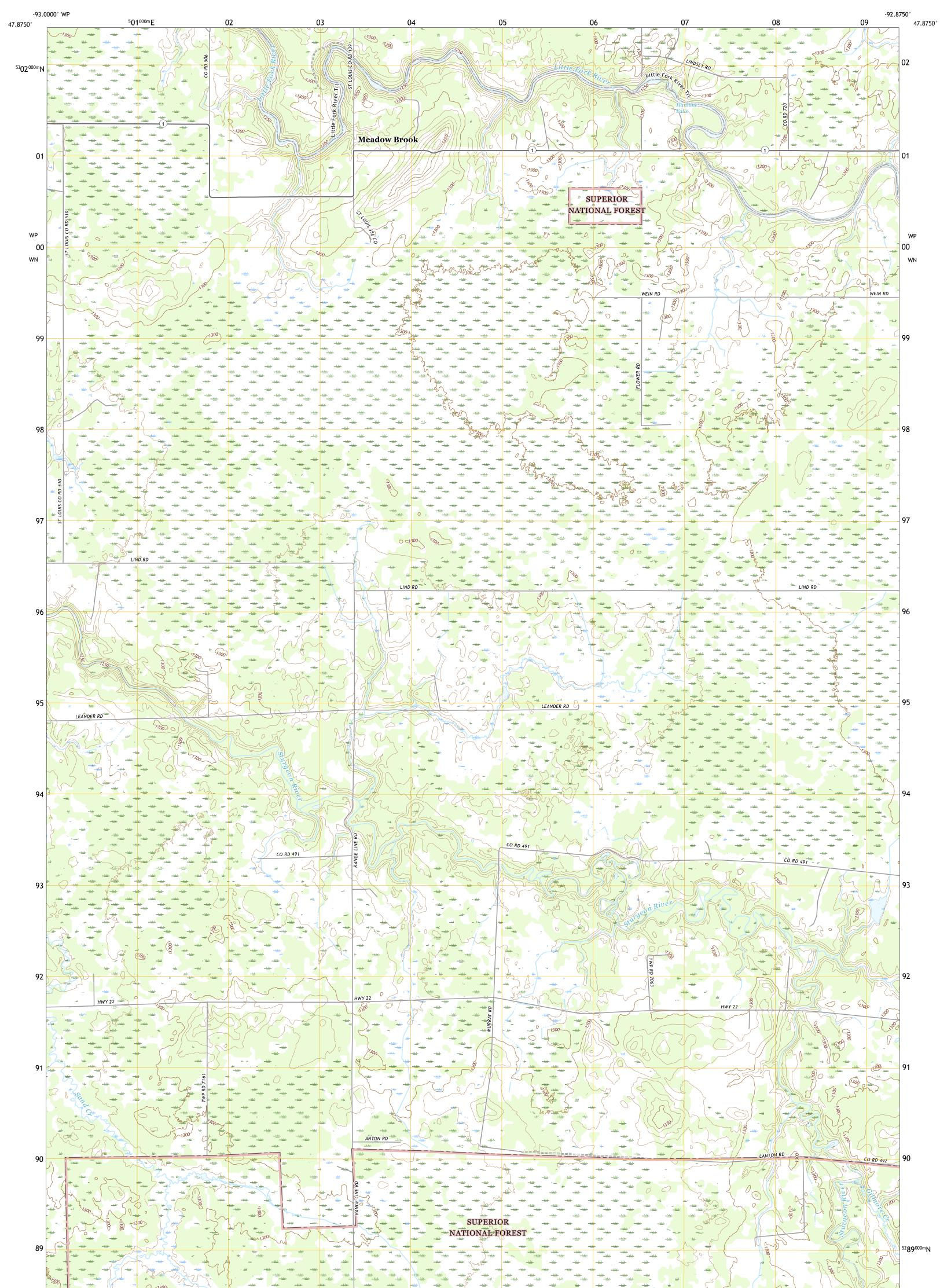




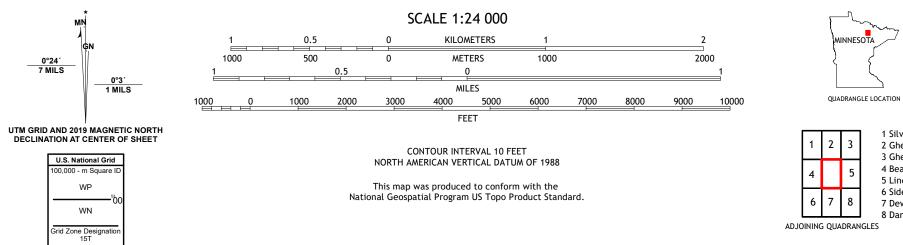
PORTST STRUCE

MEADOW BROOK QUADRANGLE MINNESOTA - SAINT LOUIS COUNTY 7.5-MINUTE SERIES

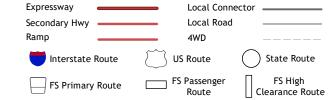




Produced by the United States Geological Survey North American Datum of 1983 (NAD83) World Geodetic System of 1984 (WGS84). Projection and 1 000-meter grid:Universal Transverse Mercator, Zone 15T This map is not a legal document. Boundaries may be generalized for this map scale. Private lands within government reservations may not be shown. Obtain permission before entering private lands.



ROAD CLASSIFICATION







1 Silverdale

2 Gheen NW

5 Linden Grove 6 Side Lake 7 Dewey Lake NW 8 Dark Lake

3 Gheen 4 Bear River

