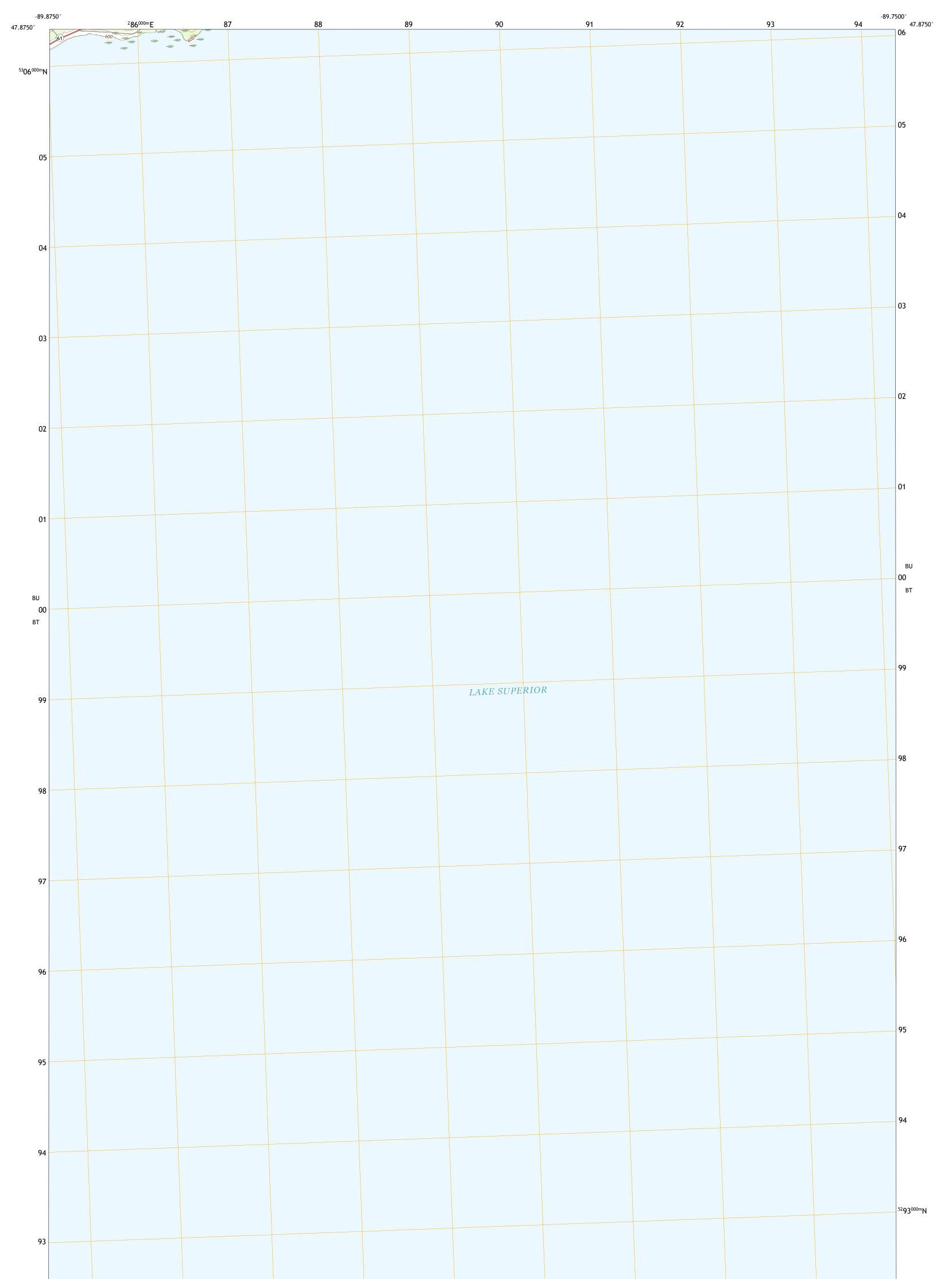





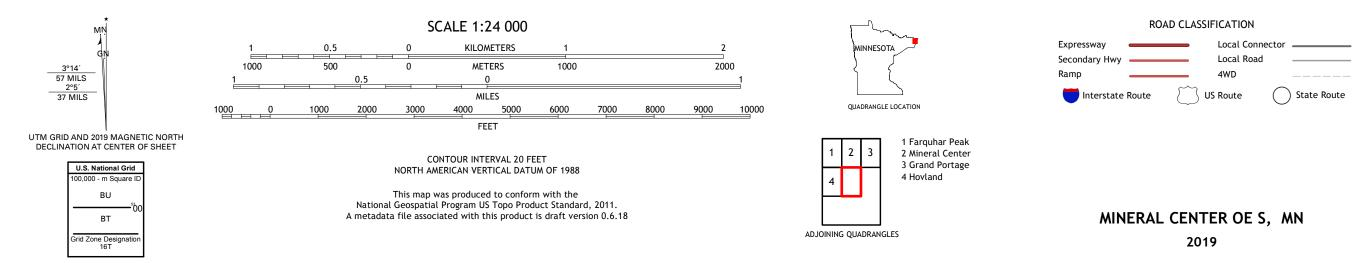
MINERAL CENTER OE S QUADRANGLE MINNESOTA - COOK COUNTY 7.5-MINUTE SERIES





Produced by the United States Geological Survey North American Datum of 1983 (NAD83) World Geodetic System of 1984 (WGS84). Projection and 1 000-meter grid:Universal Transverse Mercator, Zone 16T This map is not a legal document. Boundaries may be generalized for this map scale. Private lands within government reservations may not be shown. Obtain permission before entering private lands.

Imagery......NAIP, August 2017 - November 2017 Roads.....GNIS, Not Available Hydrography......GNIS, Not Available Hydrography.....National Hydrography Dataset, 2003 - 2019 Contours.....Nultiple sources; see metadata file 2017 - 2018 Public Land Survey System......BLM, 2017 Wetlands.....FWS National Wetlands Inventory 2011



## NSN. 7 6 4 3 0 1 6 3 7 2 9 1 4 NGA REF NO. US GS X 2 4 K 7 6 3 3 4