

7.5-MINUTE SERIES

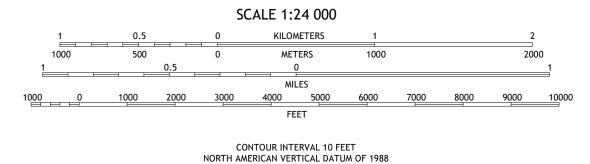


National

Wetlands

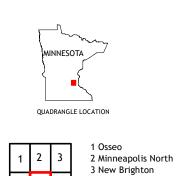


Grid Zone Designati 15T



This map was produced to conform with the

National Geospatial Program US Topo Product Standard.



ADJOINING QUADRANGLES

4 Hopkins

5 Saint Paul West

6 Eden Prairie

7 Bloomington

8 Saint Paul SW

