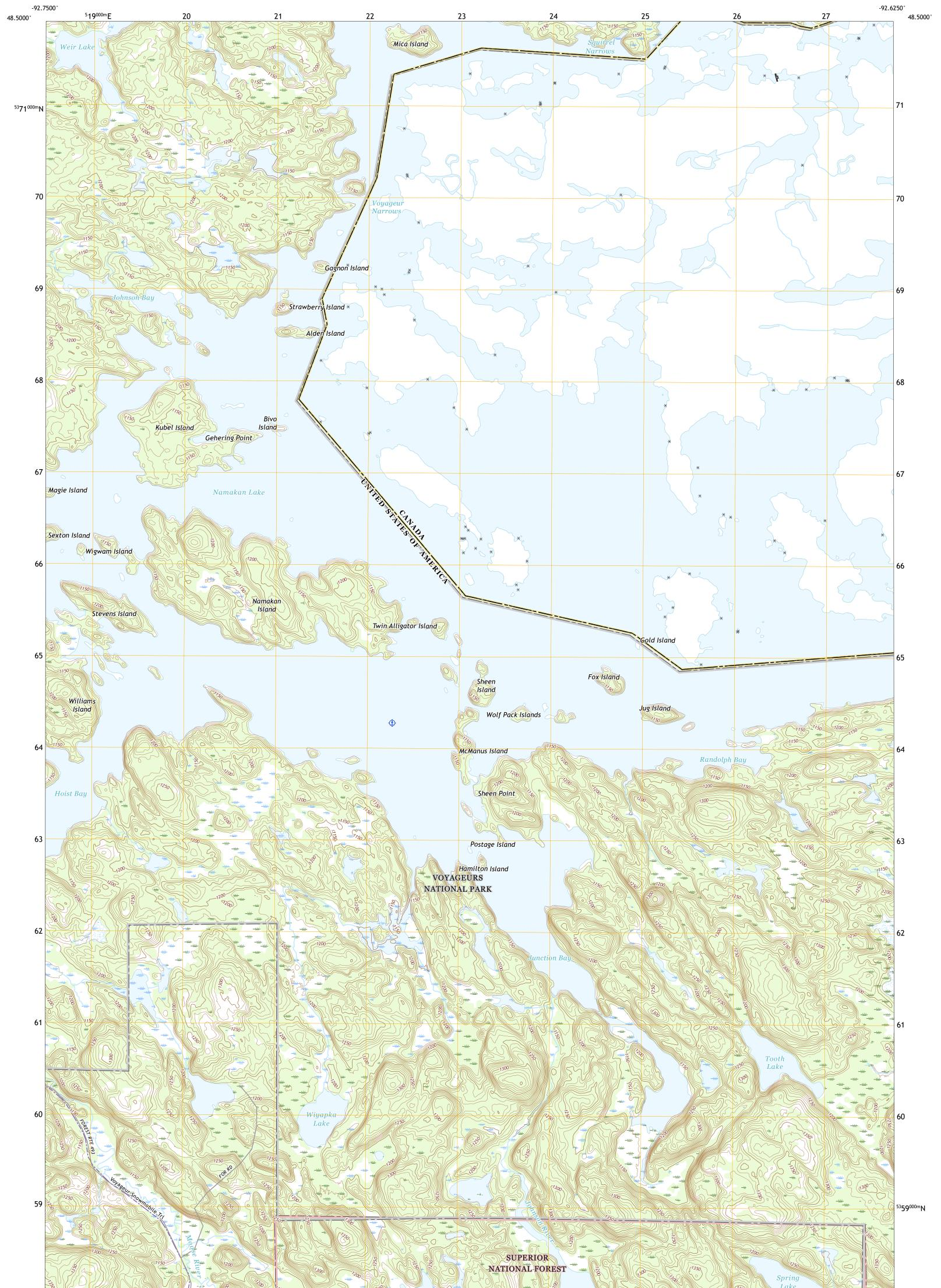


The National Map US Topo

UTS STREET

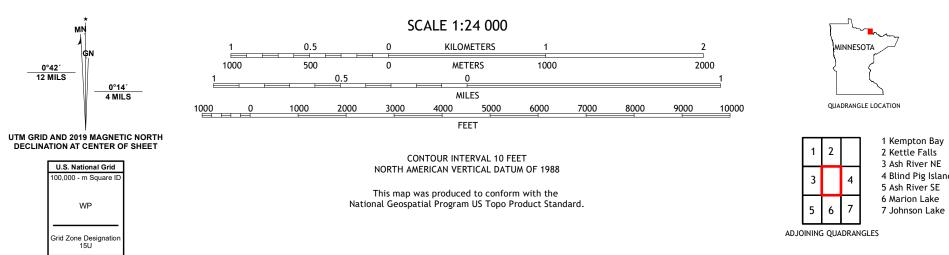
NAMAKAN ISLAND QUADRANGLE MINNESOTA - SAINT LOUIS COUNTY 7.5-MINUTE SERIES

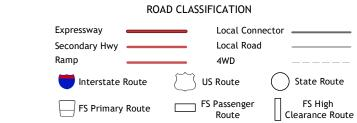


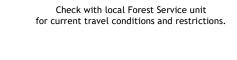


Produced by the United States Geological Survey North American Datum of 1983 (NAD83) World Geodetic System of 1984 (WGS84). Projection and 1 000-meter grid:Universal Transverse Mercator, Zone 15U This map is not a legal document. Boundaries may be generalized for this map scale. Private lands within government reservations may not be shown. Obtain permission before entering private lands.

Imagery.....NAIP, August 2017 - November 2017 Roads.....U.S. Census Bureau, 2016 Roads within US Forest Service Lands.......FSTopo Data







1 Kempton Bay

2 Kettle Falls 3 Ash River NE

6 Marion Lake

4 Blind Pig Island

