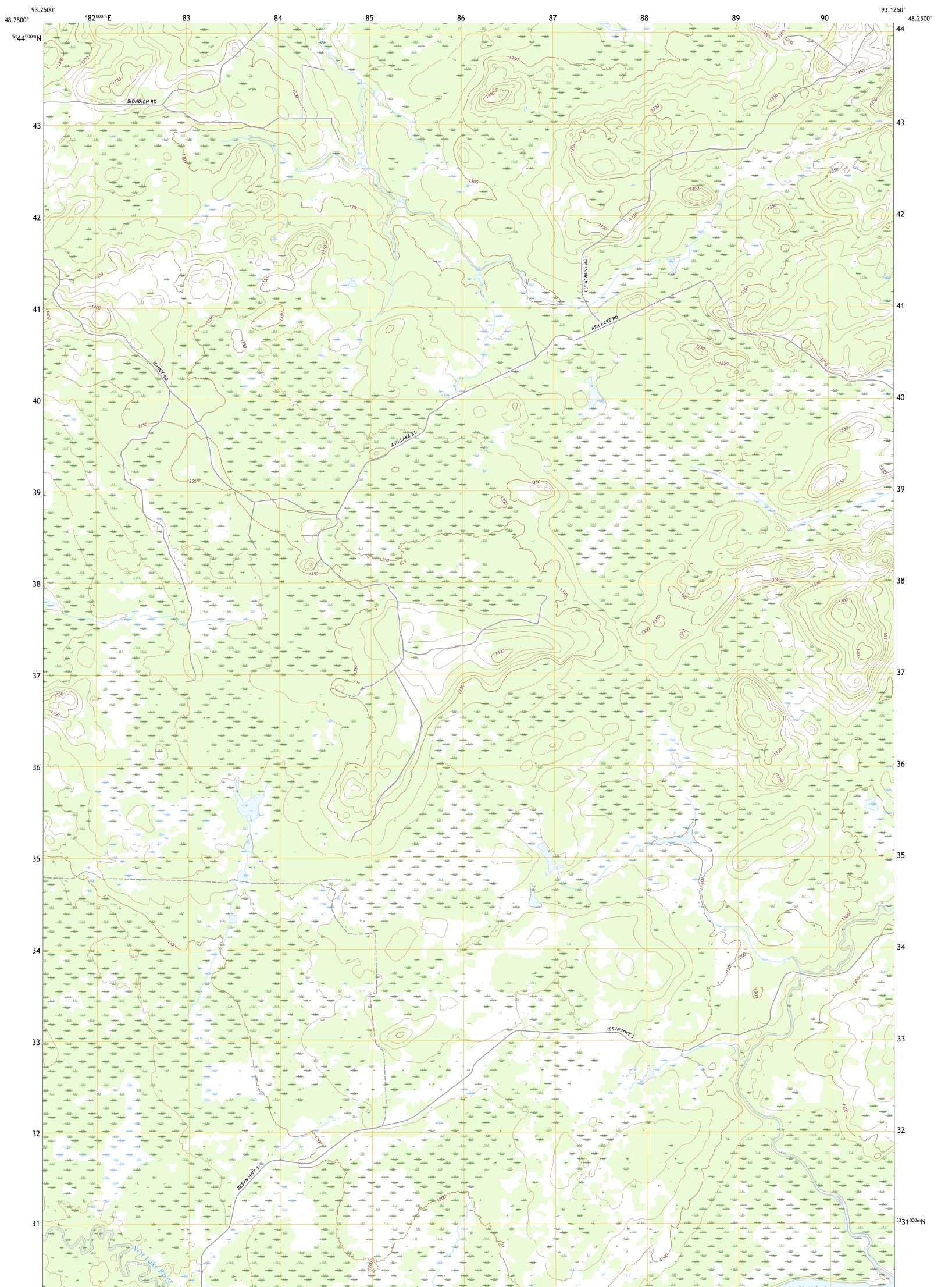



U.S. DEPARTMENT OF THE INTERIOR U.S. GEOLOGICAL SURVEY



NETT LAKE NW QUADRANGLE MINNESOTA - KOOCHICHING COUNTY 7.5-MINUTE SERIES





Produced by the United States Geological Survey North American Datum of 1983 (NAD83) World Geodetic System of 1984 (WGS84). Projection and 1 000-meter grid:Universal Transverse Mercator, Zone 15U This map is not a legal document. Boundaries may be generalized for this map scale. Private lands within government reservations may not be shown. Obtain permission before entering private lands.

 Imagery.......NAIP, August 2017 - November 2017

 Roads......NAIP, August 2017 - November 2017

 Roads......GNIS, Not Available

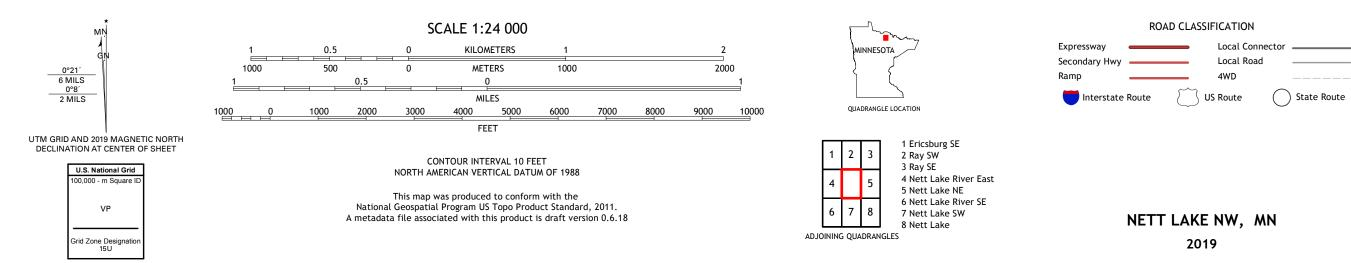
 Hydrography.....GNIS, Not Available

 Hydrography.....National Hydrography Dataset, 2003 - 2018

 Contours.....Nultiple sources; see metadata file 2017 - 2018

 Public Land Survey System.......BLM, 2017

 Wetlands......FWS National Wetlands Inventory 2011



NSN. 7643016372968 NGA REF NO. US GS X 24 K 31602