
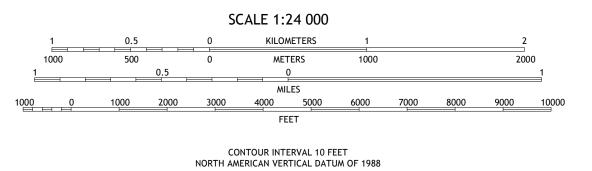


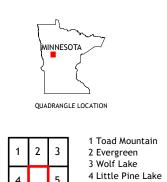
-95.5000°



Grid Zone Designation



This map was produced to conform with the National Geospatial Program US Topo Product Standard, 2011. A metadata file associated with this product is draft version 0.6.18



ADJOINING QUADRANGLES

5 Butler

6 Perham 7 New York Mills West 8 New York Mills East



-95.3750°