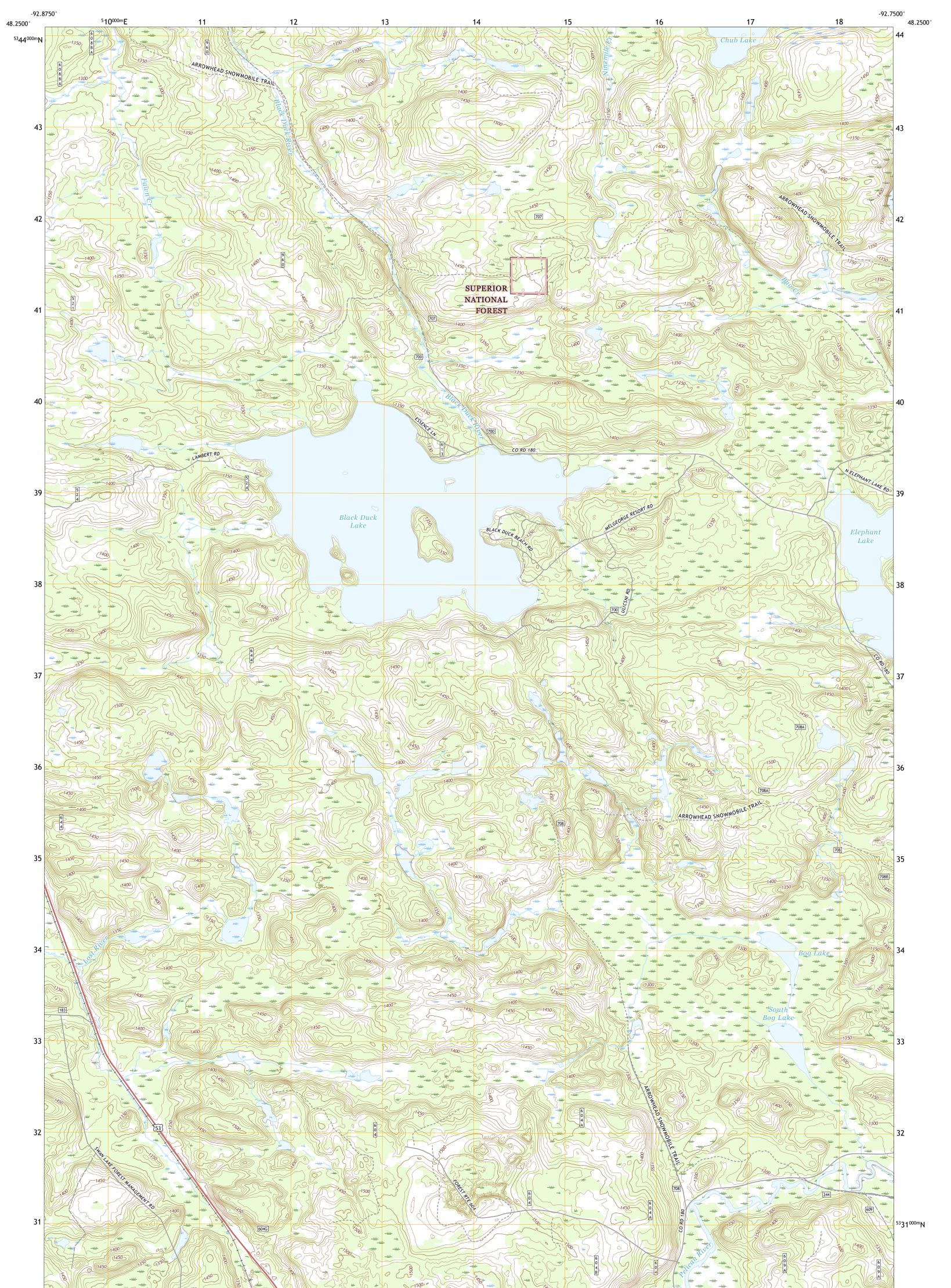




USS STREET

ORR NE QUADRANGLE MINNESOTA - SAINT LOUIS COUNTY 7.5-MINUTE SERIES





Produced by the United States Geological Survey North American Datum of 1983 (NAD83) World Geodetic System of 1984 (WGS84). Projection and 1 000-meter grid:Universal Transverse Mercator, Zone 15U This map is not a legal document. Boundaries may be generalized for this map scale. Private lands within government reservations may not be shown. Obtain permission before entering private lands.

.....NAIP, July 2017 - November 2017 Imagery.... Roads.....

 Marines.......GNIS, Not Available

 Hydrography......GNIS, Not Available

 Hydrography Dataset, 2003 - 2018

 Contours......National Elevation Dataset, 2016

 Boundaries.....Multiple sources; see metadata file 2017 - 2018

 Public Land Survey System......BLM, 2017

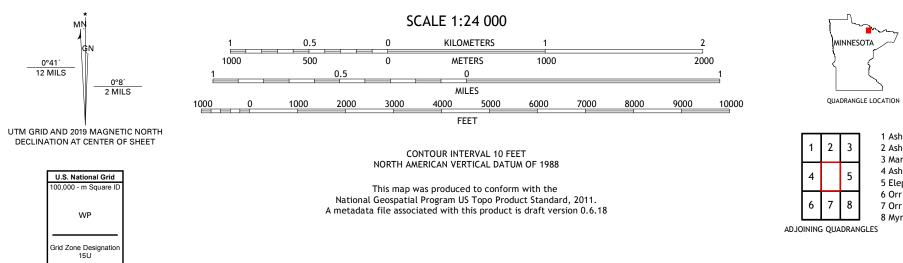
 Wetlands......FWS National Wetlands Inventory 2011

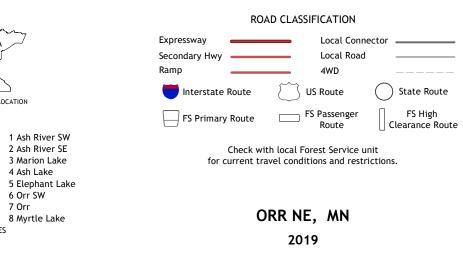
 MŅ

0°41′ 12 MILS

ĠN

WP





4 Ash Lake

6 Orr SW 7 Orr

8 Myrtle Lake

NSN. 7 6 4 3 0 1 6 3 7 3 0 3 6 NGA REF NO. US GS X 2 4 K 3 3 4 7 7