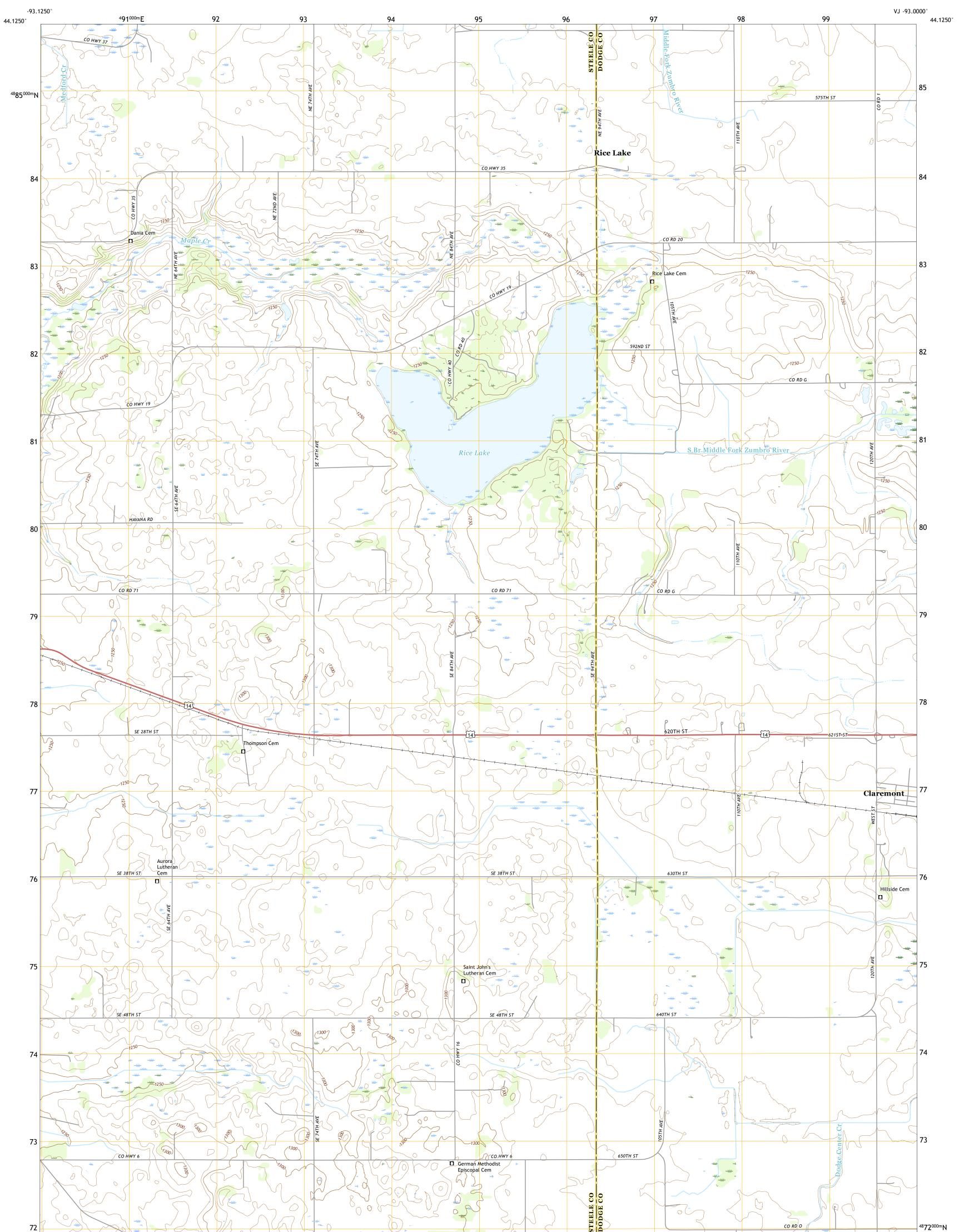
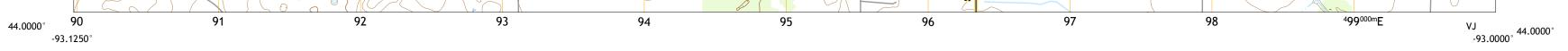




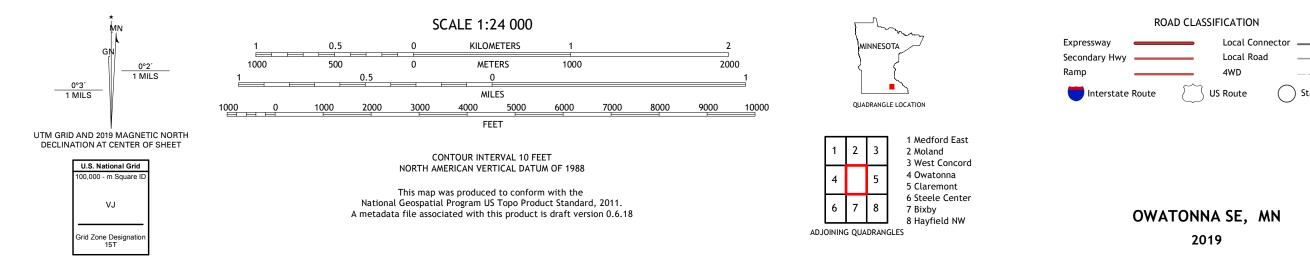
OWATONNA SE QUADRANGLE MINNESOTA 7.5-MINUTE SERIES





Produced by the United States Geological Survey North American Datum of 1983 (NAD83) World Geodetic System of 1984 (WGS84). Projection and 1 000-meter grid:Universal Transverse Mercator, Zone 15T This map is not a legal document. Boundaries may be generalized for this map scale. Private lands within government reservations may not be shown. Obtain permission before entering private lands.

Imagery.NAIP, October 2017 - November 2017Roads.U.S.CensusBureau,2016Names.GNIS, 1980 - 2018Hydrography.National Hydrography Dataset, 2000 - 2018Contours.National Elevation Dataset, 1998 - 1999Boundaries.Multiple sources; see metadata file 2017 - 2018Public Land Survey System.BLM, 2017Wetlands.FWSNationalWetlandsInventory2011



NSN. 7 6 4 3 0 1 6 3 7 3 0 5 3 NGA REF NO. US GS X 2 4 K 3 3 7 0 4

State Route