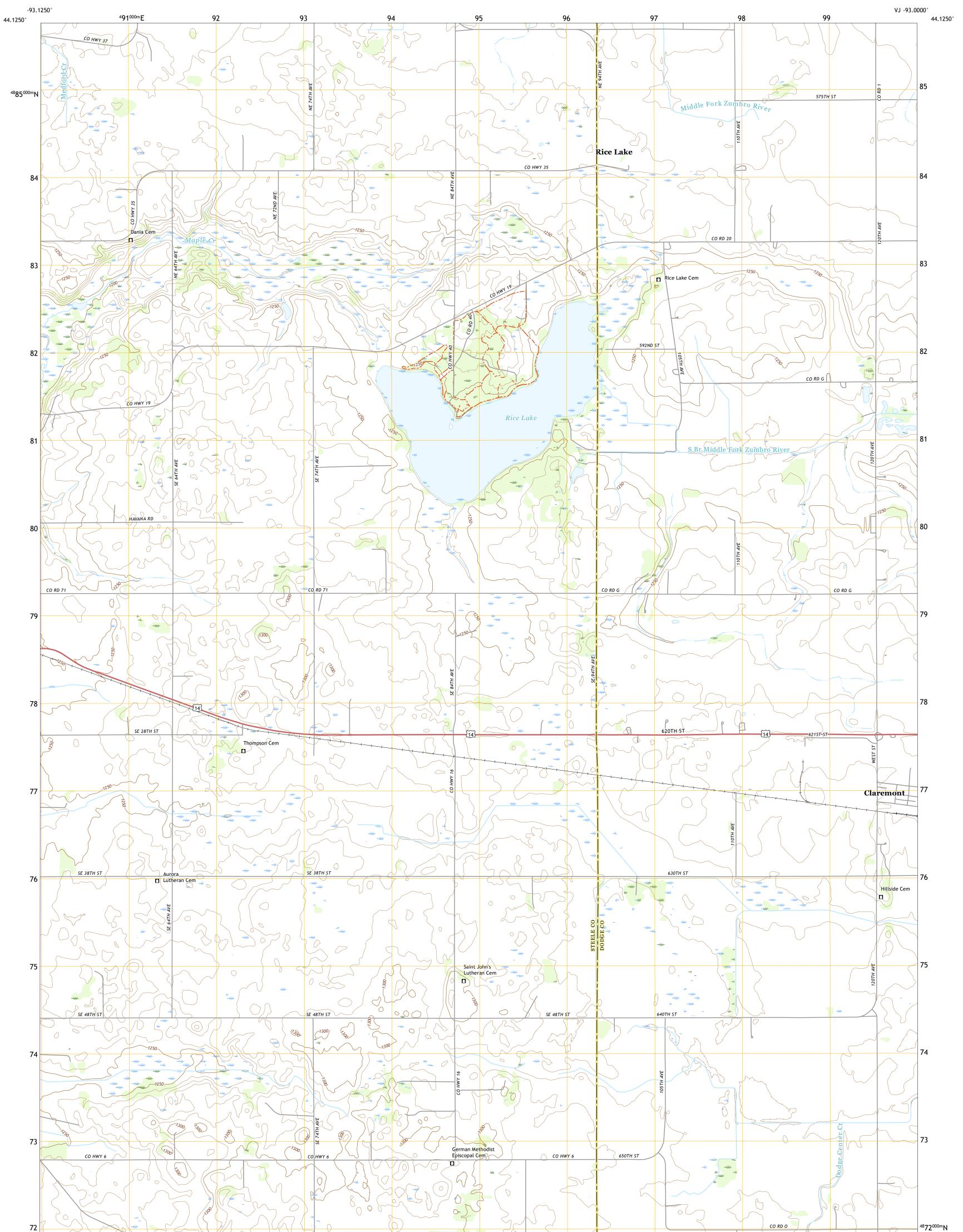



## U.S. DEPARTMENT OF THE INTERIOR U.S. GEOLOGICAL SURVEY



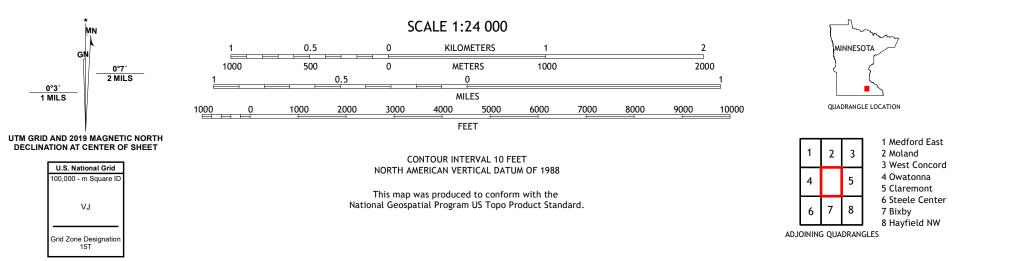
OWATONNA SE QUADRANGLE MINNESOTA 7.5-MINUTE SERIES





Produced by the United States Geological Survey North American Datum of 1983 (NAD83) World Geodetic System of 1984 (WGS84). Projection and 1 000-meter grid:Universal Transverse Mercator, Zone 15T This map is not a legal document. Boundaries may be generalized for this map scale. Private lands within government reservations may not be shown. Obtain permission before entering private lands.

Imagery......NAIP, October 2017 - November 2017Roads......NaiP, October 2017 - November 2017Roads.......NationalHydrography......NationalHydrography.....NationalElevationBoundaries......NultipleSources; seePublicLandSurveySystem......BLM, 2020Wetlands......FWSNationalWetlandsInventory2011



 Expressway
 Local Connector

 Secondary Hwy
 Local Road

 Ramp
 4WD

 Interstate Route
 US Route

OWATONNA SE, MN

2022

