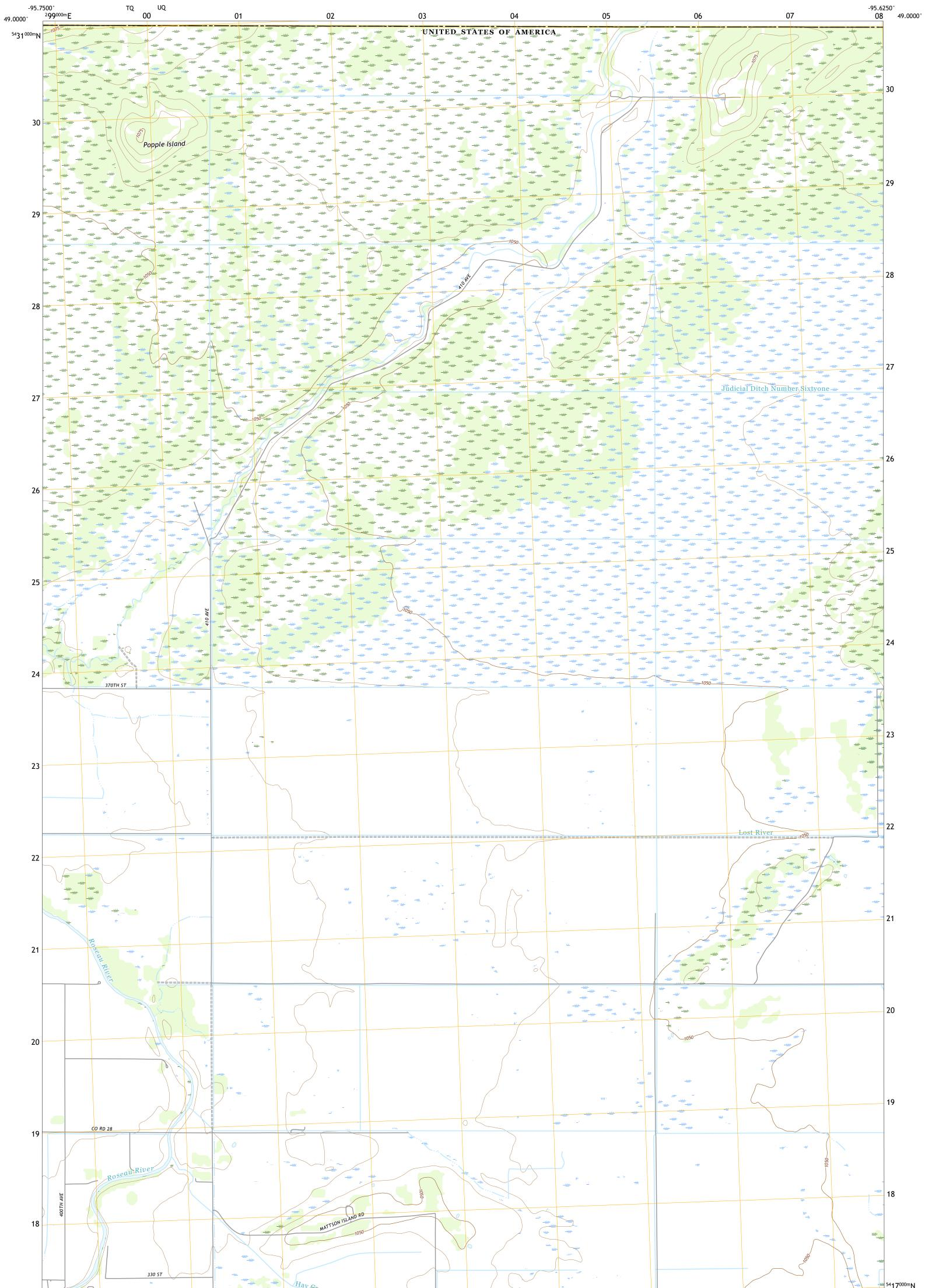



U.S. DEPARTMENT OF THE INTERIOR U.S. GEOLOGICAL SURVEY



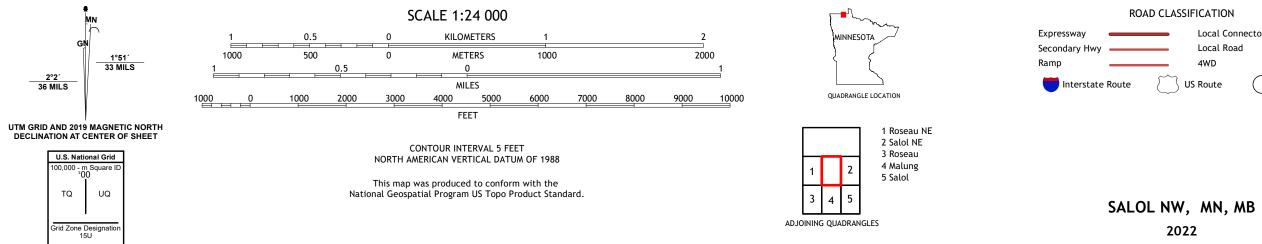
SALOL NW QUADRANGLE MINNESOTA - ROSEAU COUNTY 7.5-MINUTE SERIES





Produced by the United States Geological Survey North American Datum of 1983 (NAD83) World Geodetic System of 1984 (WGS84). Projection and 1 000-meter grid:Universal Transverse Mercator, Zone 15U This map is not a legal document. Boundaries may be generalized for this map scale. Private lands within government reservations may not be shown. Obtain permission before entering private lands.

Imagery......NAIP, August 2017 - November 2017 Roads......GNIS, 1980 Hydrography......National Hydrography Dataset, 2004 - 2018 Contours.....National Elevation Dataset, 2012 Boundaries......Multiple sources; see metadata file 2015 - 2021 Public Land Survey System......BLM, 2020 Wetlands......BLM, 1983



ROAD CLASSIFICATION Local Connector _____ Local Road _____ ____ 4WD _____ US Route State Route

2022

