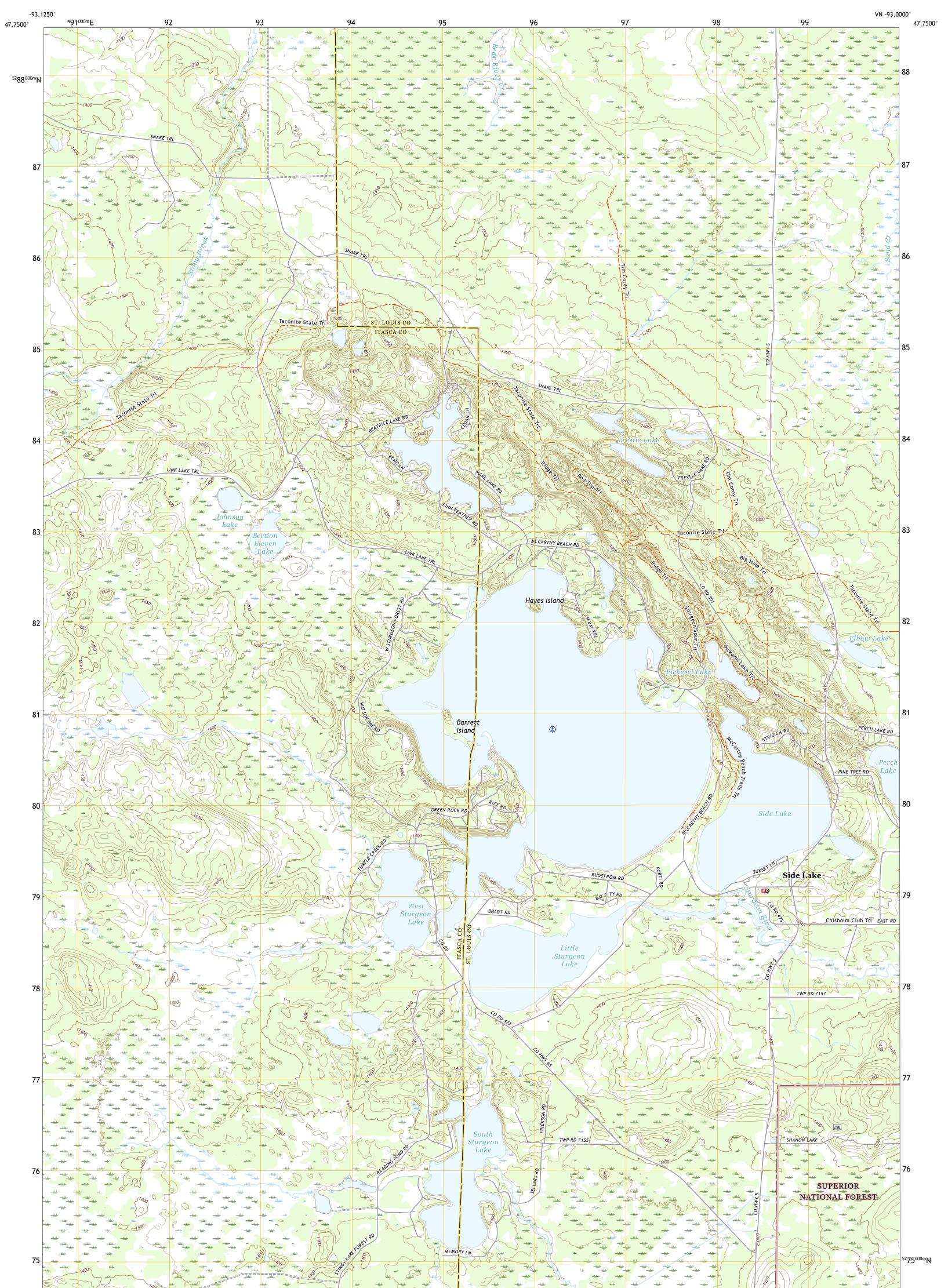
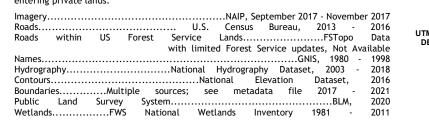


SIDE LAKE QUADRANGLE MINNESOTA 7.5-MINUTE SERIES





Produced by the United States Geological Survey North American Datum of 1983 (NAD83) World Geodetic System of 1984 (WGS84). Projection and 1 000-meter grid:Universal Transverse Mercator, Zone 15T This map is not a legal document. Boundaries may be generalized for this map scale. Private lands within government reservations may not be shown. Obtain permission before entering private lands.

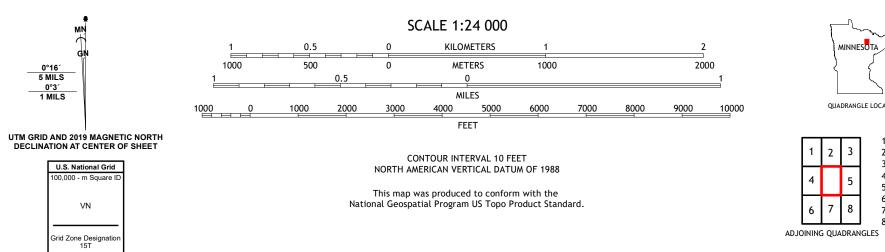


MŅ (

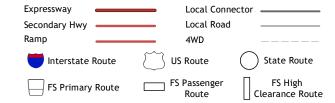
VN

0°16′ 5 MILS

0°3′ 1 MILS



ROAD CLASSIFICATION



Check with local Forest Service unit for current travel conditions and restrictions.



QUADRANGLE LOCATION

2 3

5

8

1 Togo 2 Bear River 3 Meadow Brook

4 Sherry Lake

5 Dewey Lake 5 Dewey Lake NW 6 O'Leary Lake 7 Stingy Lake 8 Dewey Lake

