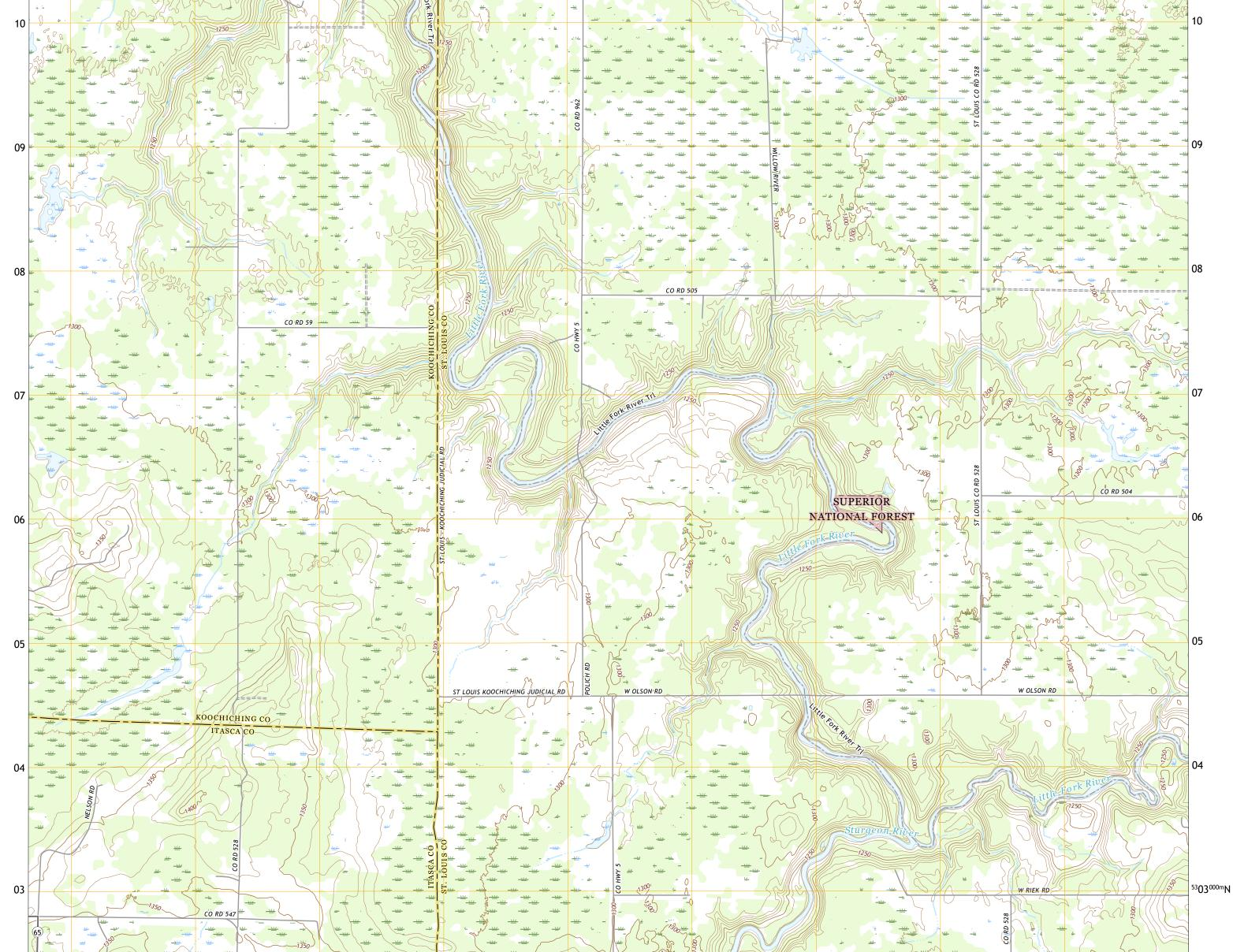


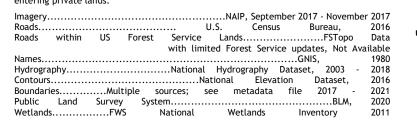
Greaney Cem S WILLOW RIVER RD WILLOW RIVER RD S 0





Produced by the United States Geological Survey North American Datum of 1983 (NAD83) World Geodetic System of 1984 (WGS84). Projection and 1 000-meter grid:Universal Transverse Mercator, Zone 15T This map is not a legal document. Boundaries may be generalized for this map scale. Private lands within government reservations may not be shown. Obtain permission before entering private lands.

11

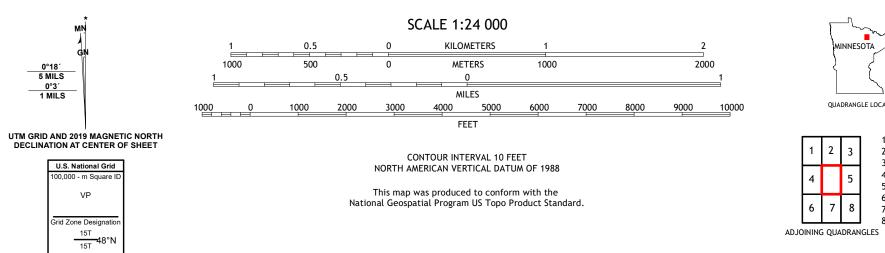


МŅ

VP

0°18′ 5 MILS

0°3′ 1 MILS



ROAD CLASSIFICATION

ST LOUIS\_CO RD 503



Check with local Forest Service unit for current travel conditions and restrictions.

QUADRANGLE LOCATION

1 2 3

5

8

1 Nett Lake SW

2 Nett Lake 3 Orr SW

4 Rauch 5 Gheen NW

6 Togo 7 Bear River

8 Meadow Brook

SILVERDALE, MN

2022