


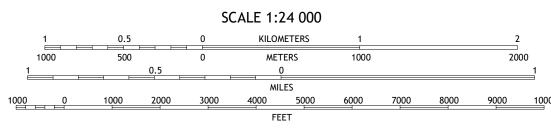
Produced by the United States Geological Survey
North American Datum of 1983 (NAD83)
World Geodetic System of 1984 (WGS84). Projection and
1 000-meter grid:Universal Transverse Mercator, Zone 15T
This map is not a legal document. Boundaries may be
generalized for this map scale. Private lands within government
reservations may not be shown. Obtain permission before
entering private lands entering private lands.



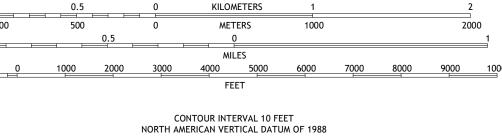
U.S. National Grid 100,000 - m Square ID

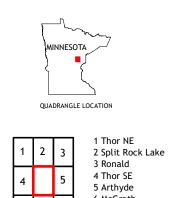
VM

Grid Zone Designation 15T



This map was produced to conform with the National Geospatial Program US Topo Product Standard.





ADJOINING QUADRANGLES

6 McGrath 7 Kroschel NW 8 Giese



