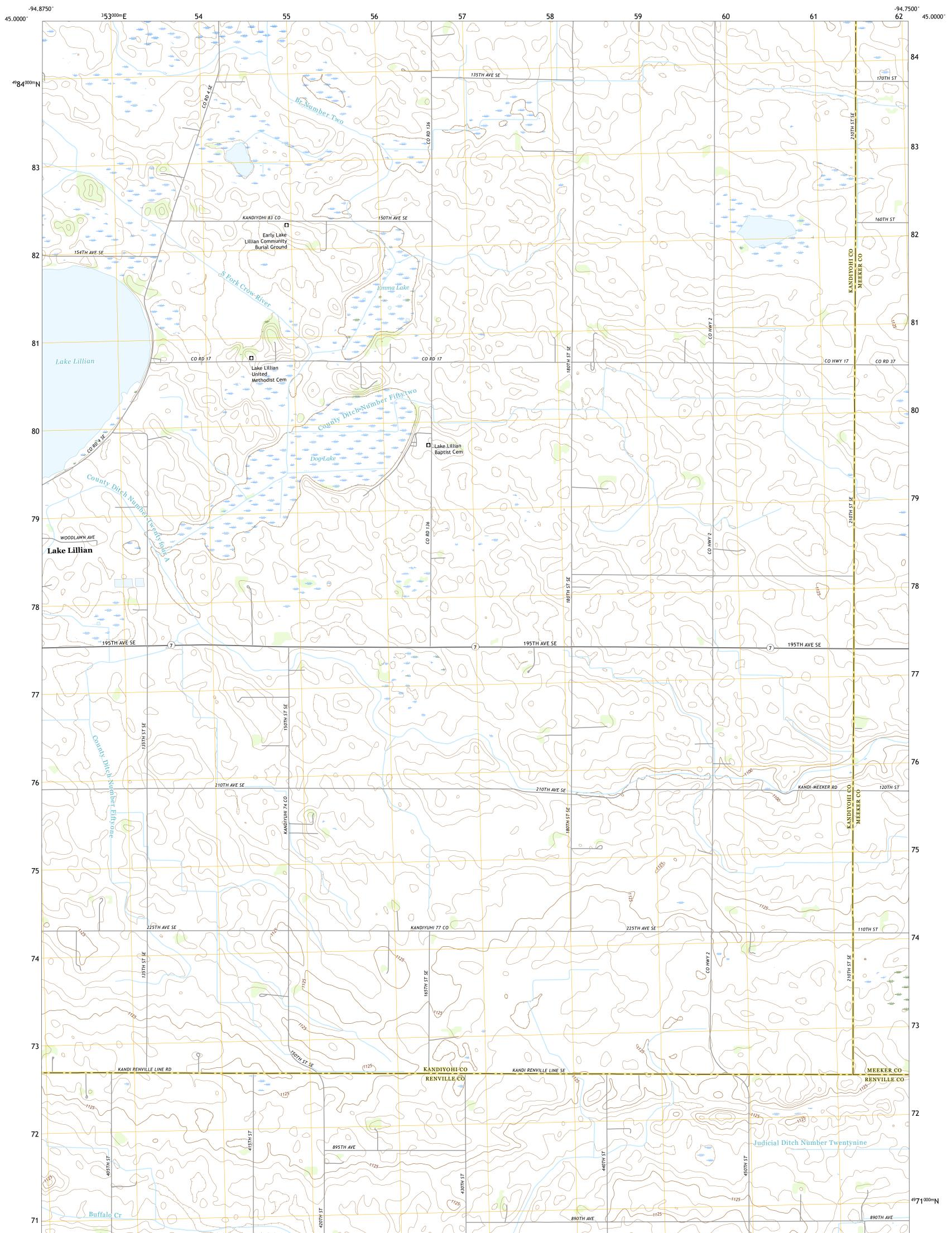
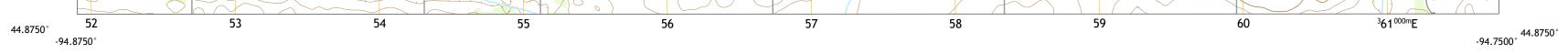


## U.S. DEPARTMENT OF THE INTERIOR U.S. GEOLOGICAL SURVEY



THORPE QUADRANGLE MINNESOTA 7.5-MINUTE SERIES





Produced by the United States Geological Survey North American Datum of 1983 (NAD83) World Geodetic System of 1984 (WGS84). Projection and 1 000-meter grid:Universal Transverse Mercator, Zone 15T This map is not a legal document. Boundaries may be generalized for this map scale. Private lands within government reservations may not be shown. Obtain permission before entering private lands.

 Imagery......NAIP, August 2017 - November 2017

 Roads......Naiper Stream
 U.S. Census Bureau, 2016

 Names.......GNIS, 1980 - 2021

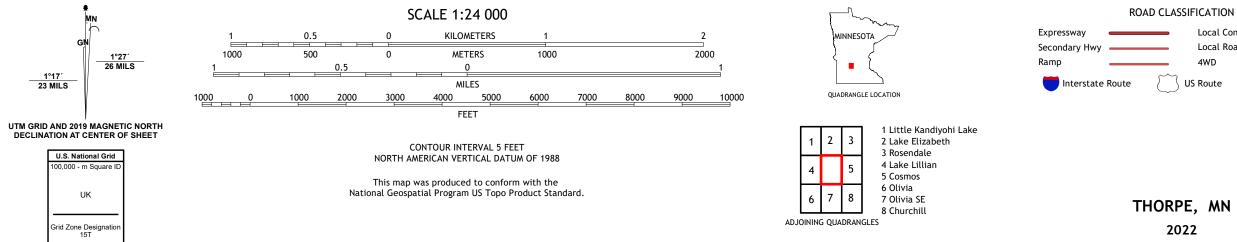
 Hydrography.....National Hydrography Dataset, 2002 - 2018

 Contours.....National Elevation Dataset, 2013

 Boundaries.....Multiple sources; see metadata file 2016 - 2021

 Public Land Survey System......BLM, 2020

 Wetlands.....FWS National Wetlands Inventory 2011



ROAD CLASSIFICATION Local Connector \_\_\_\_ Local Road 4WD US Route State Route

