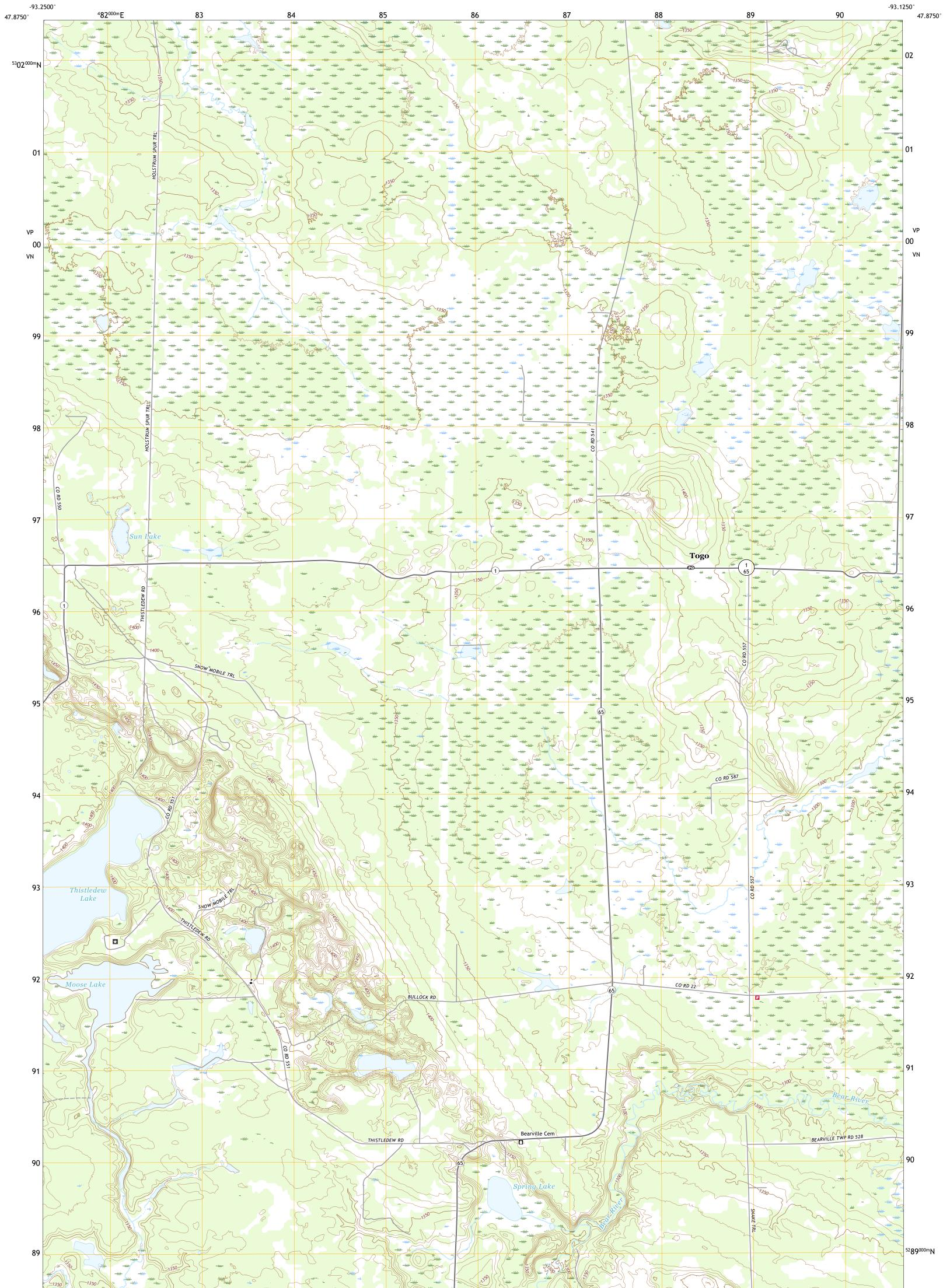
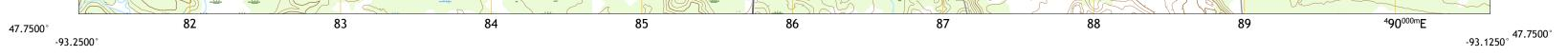


U.S. DEPARTMENT OF THE INTERIOR U.S. GEOLOGICAL SURVEY



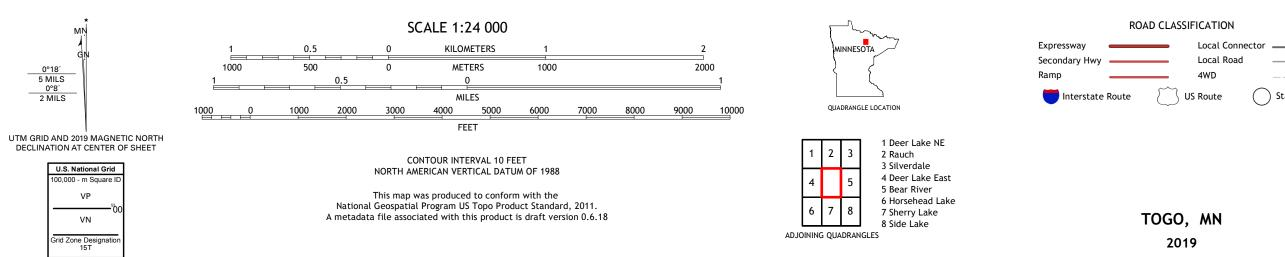
TOGO QUADRANGLE MINNESOTA - ITASCA COUNTY 7.5-MINUTE SERIES





Produced by the United States Geological Survey North American Datum of 1983 (NAD83) World Geodetic System of 1984 (WGS84). Projection and 1 000-meter grid:Universal Transverse Mercator, Zone 15T This map is not a legal document. Boundaries may be generalized for this map scale. Private lands within government reservations may not be shown. Obtain permission before entering private lands.

Imagery......NAIP, July 2017 - November 2017 Roads......NAIP, July 2017 - November 2017 Names......GNIS, 1980 - 2018 Hydrography......GNIS, 1980 - 2018 Contours.....National Hydrography Dataset, 1899 - 2018 Contours......National Elevation Dataset, 2016 Boundaries......Multiple sources; see metadata file 2017 - 2018 Public Land Survey System......BLM, 2017 Wetlands......FWS National Wetlands Inventory 1981 - 2011





State Route