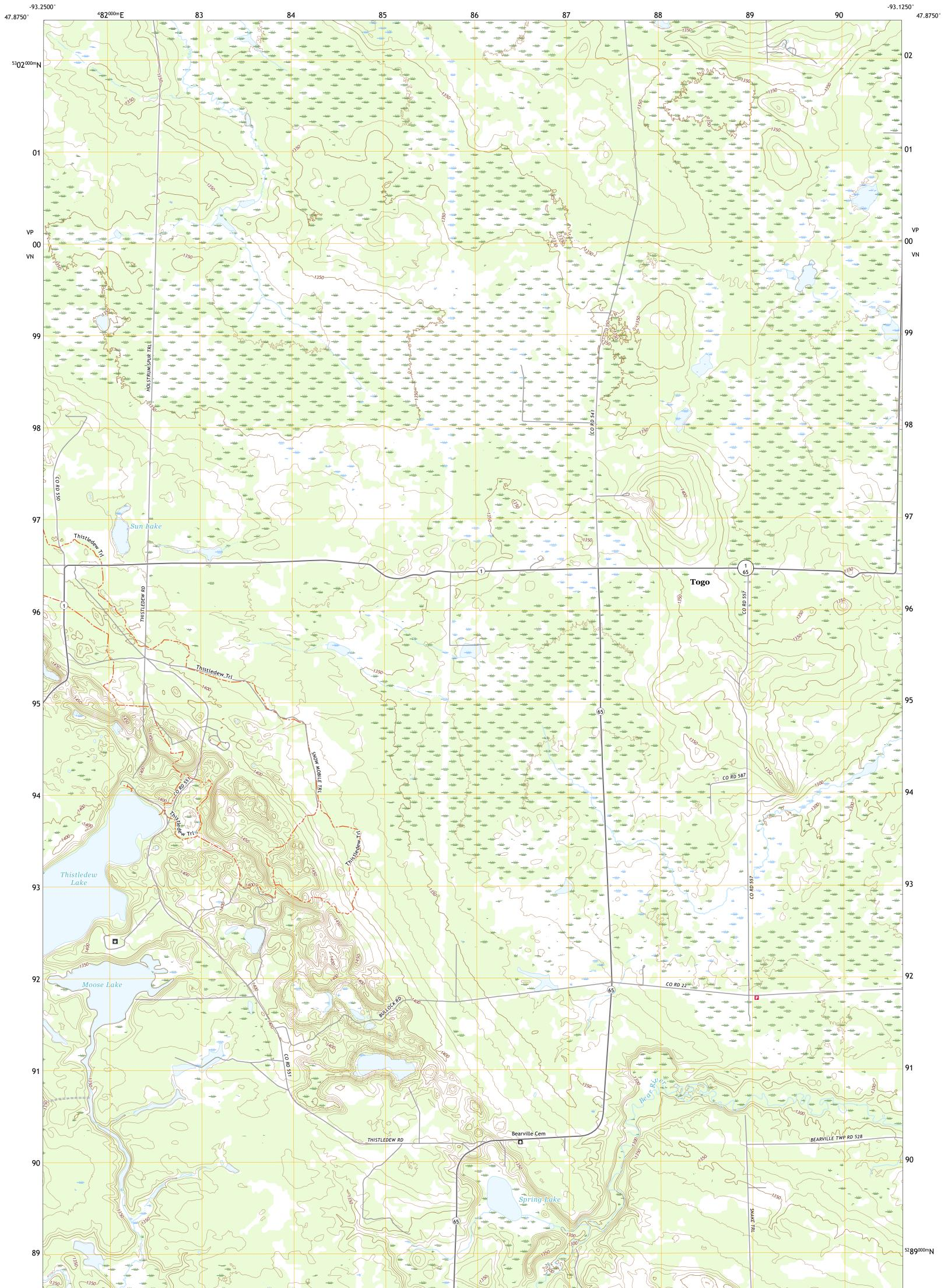
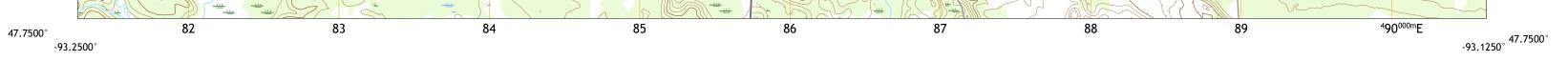


U.S. DEPARTMENT OF THE INTERIOR U.S. GEOLOGICAL SURVEY



TOGO QUADRANGLE MINNESOTA - ITASCA COUNTY 7.5-MINUTE SERIES



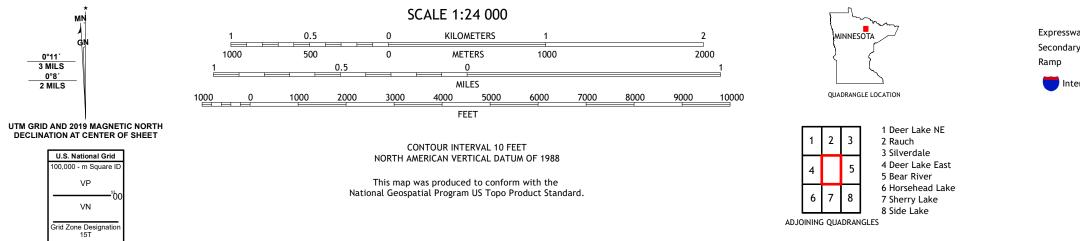


Produced by the United States Geological Survey North American Datum of 1983 (NAD83) World Geodetic System of 1984 (WGS84). Projection and 1 000-meter grid:Universal Transverse Mercator, Zone 15T This map is not a legal document. Boundaries may be generalized for this map scale. Private lands within government reservations may not be shown. Obtain permission before entering private lands.

MŅ

0°11′ 3 MILS

0°8′ 2 MILS





TOGO, MN 2022