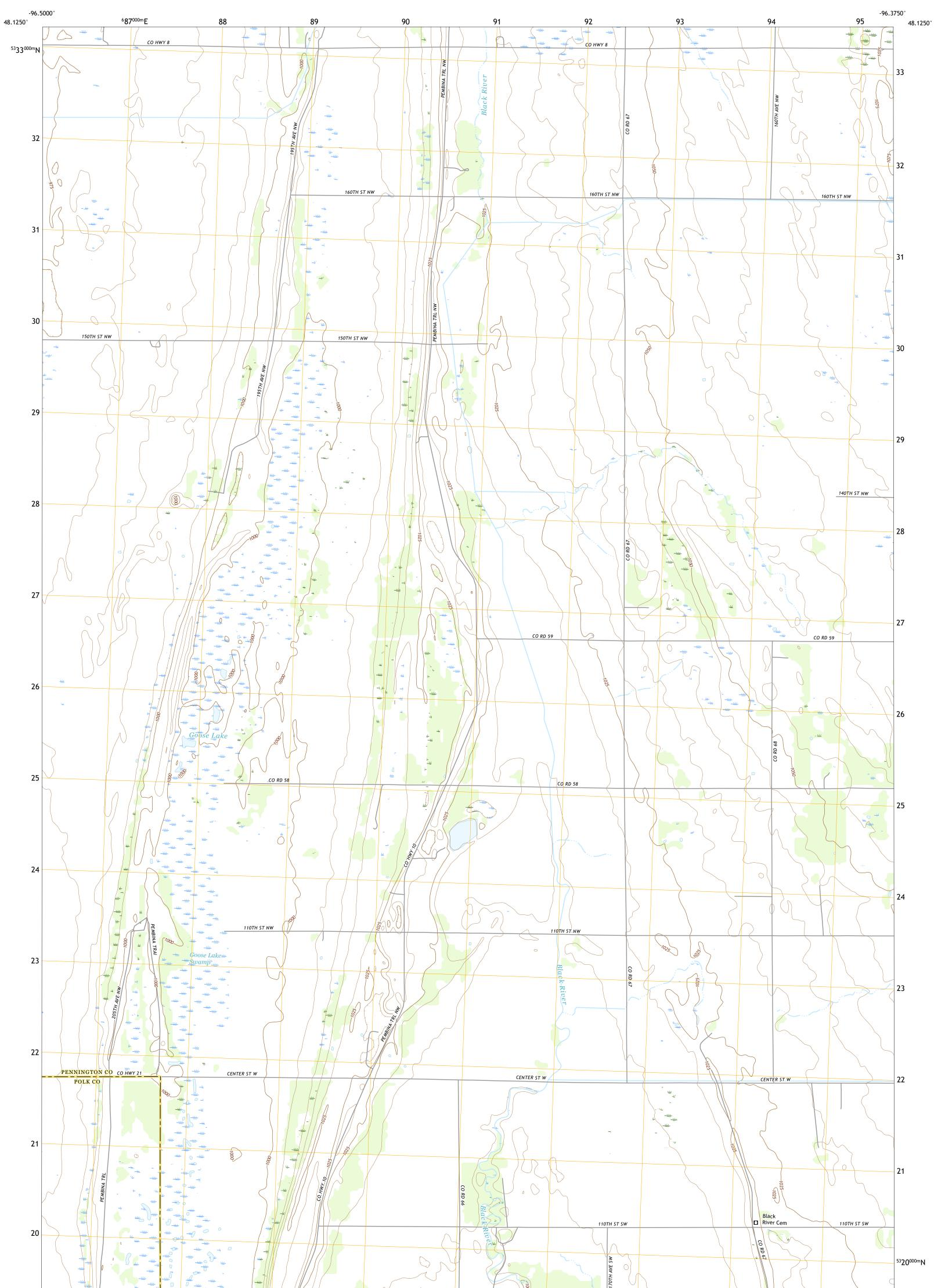



VIKING SW QUADRANGLE MINNESOTA 7.5-MINUTE SERIES

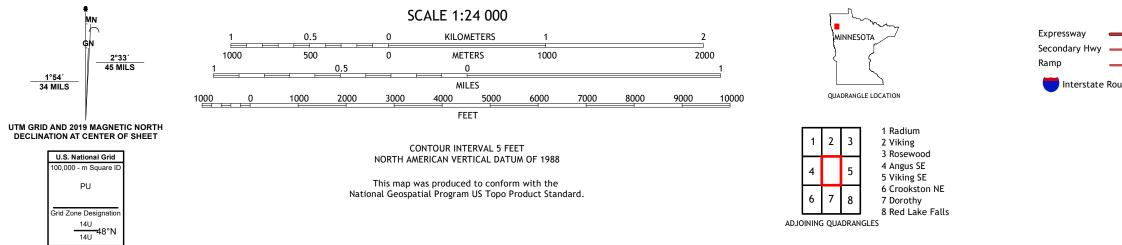




Produced by the United States Geological Survey North American Datum of 1983 (NAD83) World Geodetic System of 1984 (WGS84). Projection and 1 000-meter grid:Universal Transverse Mercator, Zone 14U\14T This map is not a legal document. Boundaries may be generalized for this map scale. Private lands within government reservations may not be shown. Obtain permission before entering private lands.

Science for a changing world

U.S. DEPARTMENT OF THE INTERIOR U.S. GEOLOGICAL SURVEY



 ROAD CLASSIFICATION

 Expressway

 Secondary Hwy

 Local Connector

 Local Road

 4WD

 Interstate Route

 US Route

 State Route

VIKING SW, MN

2022

