
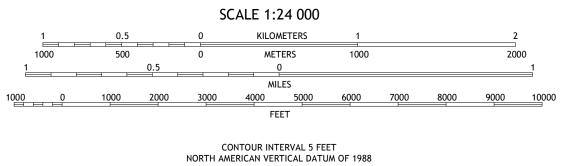


entering private lands.

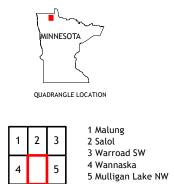


UP

Grid Zone Designation



This map was produced to conform with the National Geospatial Program US Topo Product Standard, 2011. A metadata file associated with this product is draft version 0.6.18



ADJOINING QUADRANGLES

6 Wannaska SW 7 Skime 8 Mulligan Lake SW

