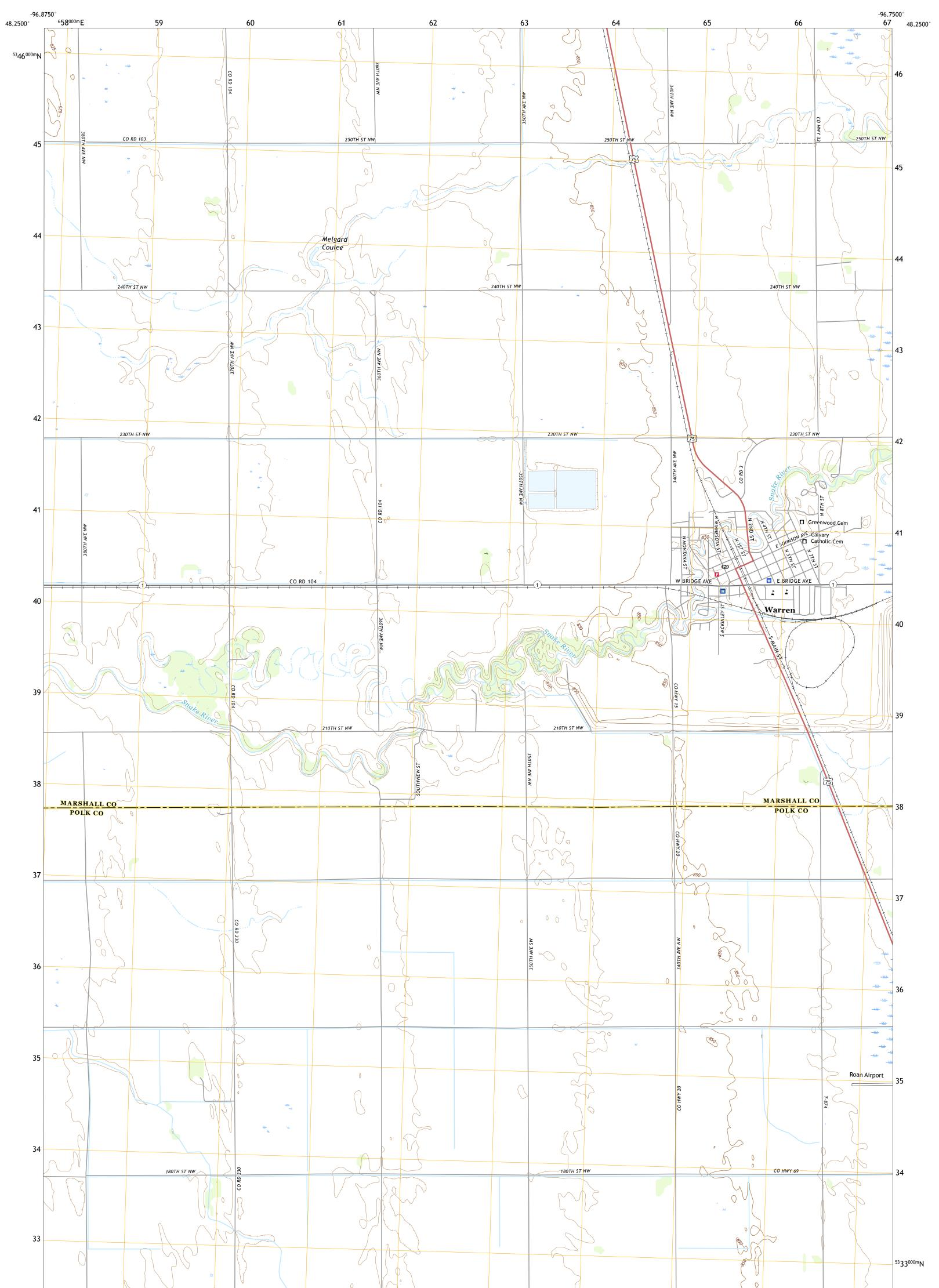





WARREN QUADRANGLE MINNESOTA 7.5-MINUTE SERIES





Produced by the United States Geological Survey North American Datum of 1983 (NAD83) World Geodetic System of 1984 (WGS84). Projection and 1 000-meter grid:Universal Transverse Mercator, Zone 14U This map is not a legal document. Boundaries may be generalized for this map scale. Private lands within government reservations may not be shown. Obtain permission before entering private lands.

 Imagery......NAIP, July 2017 - November 2017

 Roads......U.S.
 Census
 Bureau,
 2016

 Names......GNIS, 2007 - 2019

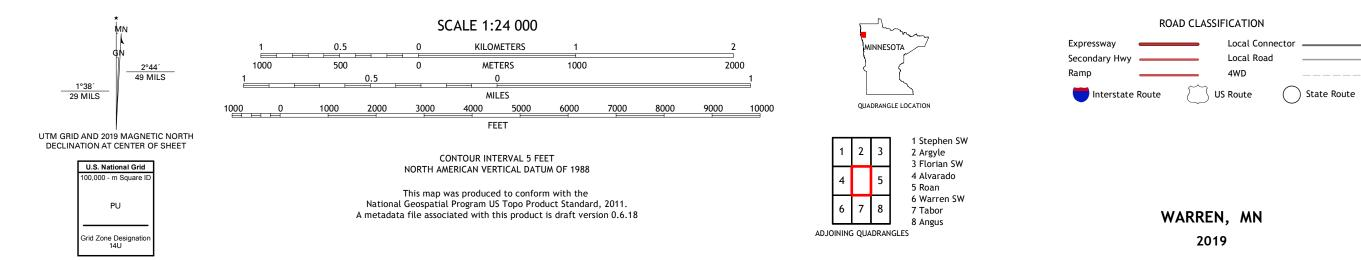
 Hydrography.....National
 Hydrography Dataset,
 2004 - 2018

 Contours.....National
 Elevation
 Dataset,
 2011

 Boundaries.....Multiple
 sources; see
 metadata
 file
 2017 - 2018

 Public
 Land
 Survey
 System........BLM,
 2017

 Wetlands......FWS
 National
 Wetlands
 Inventory
 1983



NGA REF NO. US GSX24 K47511