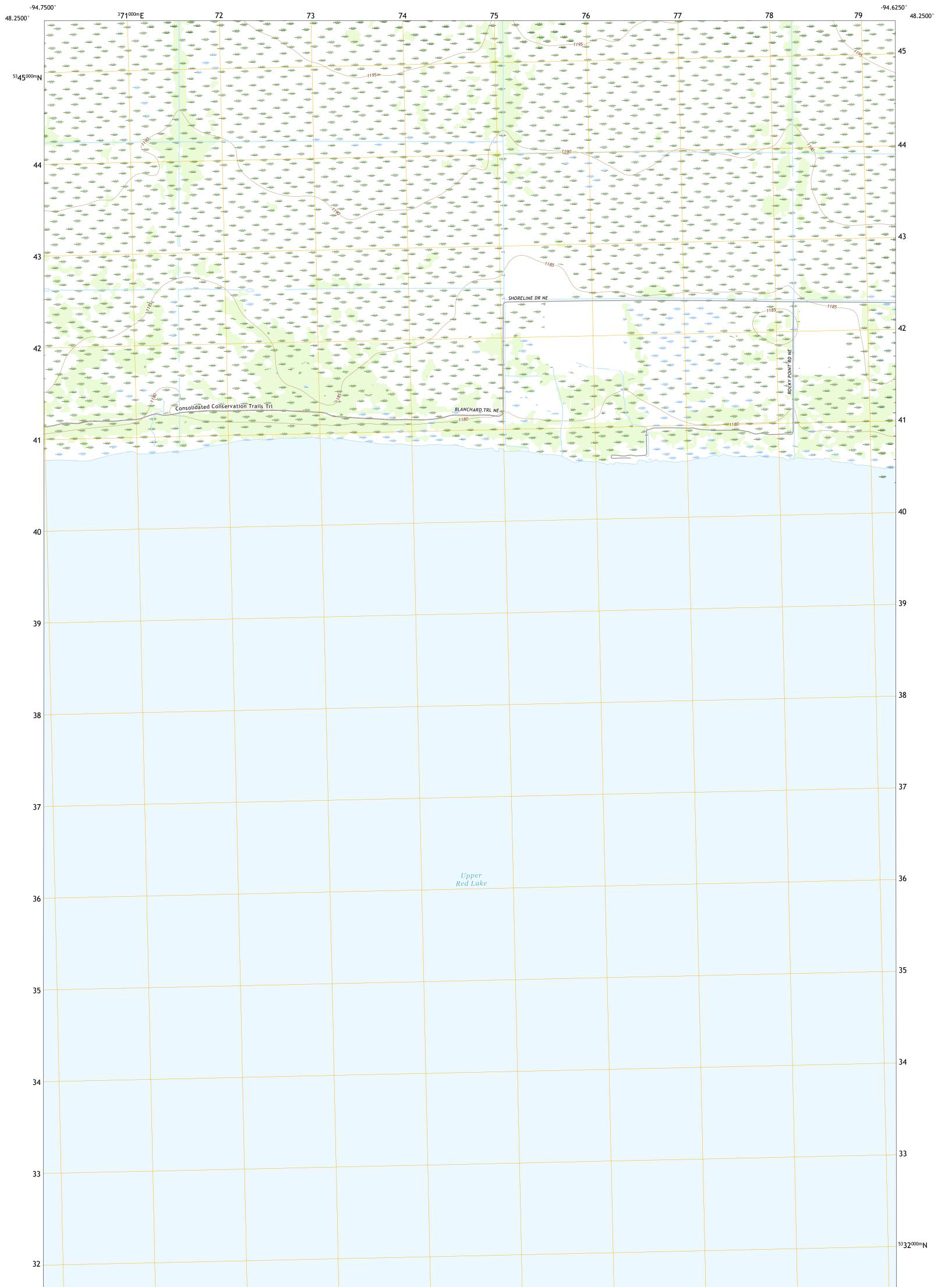



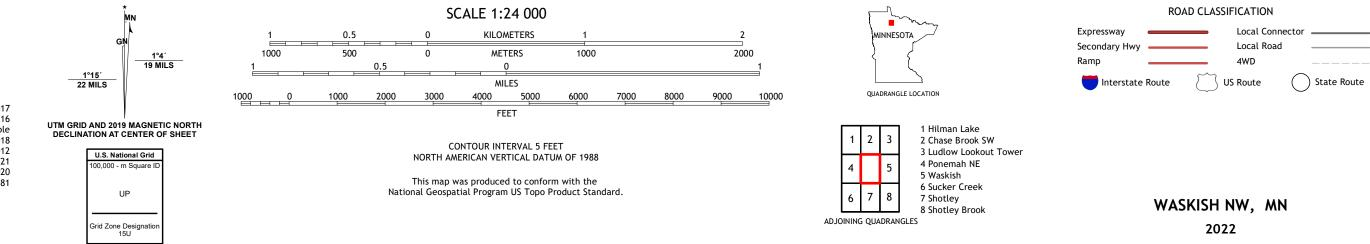
## The National Map US Topo

WASKISH NW QUADRANGLE MINNESOTA - BELTRAMI COUNTY 7.5-MINUTE SERIES





Produced by the United States Geological Survey North American Datum of 1983 (NAD83) World Geodetic System of 1984 (WGS84). Projection and 1 000-meter grid:Universal Transverse Mercator, Zone 15U This map is not a legal document. Boundaries may be generalized for this map scale. Private lands within government reservations may not be shown. Obtain permission before entering private lands.



## NGA REF NO.U S G S X 2 4 K 4 7 6 2 0